

Technical Report

Machine Learning-Aided Operations and Communications of Unmanned Aerial Vehicles: A Contemporary Survey

Harrison Kurunathan*
Kai Li*
Wei Ni
Ekram Hossein
Hailong Huanh

*CISTER Research Centre CISTER-TR-220802

Machine Learning-Aided Operations and Communications of Unmanned Aerial Vehicles: A Contemporary Survey

Harrison Kurunathan*, Kai Li*, Wei Ni, Ekram Hossein, Hailong Huanh

*CISTER Research Centre

Polytechnic Institute of Porto (ISEP P.Porto)

Rua Dr. António Bernardino de Almeida, 431

4200-072 Porto

Portugal

Tel.: +351.22.8340509, Fax: +351.22.8321159

E-mail: jhk@isep.ipp.pt, kai@isep.ipp.pt, Wei.Ni@data61.csiro.au

https://www.cister-labs.pt

Abstract

Over the past decade. Unmanned Aerial Vehicles (UAVs) have provided pervasive, efficient, and cost-effective solutions for data collection and communications. Their excellent mobility, flexibility, and fast deployment enable UAVs to be extensively utilized in agriculture, medical, rescue missions, smart cities, and intelligent transportation systems. Machine learning (ML) has been increasingly demonstrating its capability of improving the automation and operation precision of UAVs and many UAV-assisted applications, such as communications, sensing, and data collection. The ongoing amalgamation of UAV and ML techniques is creating a significant synergy and empowering UAVs with unprecedented intelligence and autonomy. This survey aims to provide a timely and comprehensive overview of ML techniques used in UAV operations and communications and identify the potential growth areas and research gaps. We emphasize the four key components of UAV operations and communications to which ML can significantly contribute, namely, perception and feature extraction, feature interpretation and regeneration, trajectory and mission planning, and aerodynamic control and operation. We classify the latest popular ML tools based on their applications to the four components and conduct gap analyses. This survey also takes a step forward by pointing out significant challenges in the upcoming realm of ML-aided automated UAV operations and communications. It is revealed that different ML techniques dominate the applications to the four key modules of UAV operations and communications. While there is an increasing trend of cross-module designs, little effort has been devoted to an end-to-end ML framework, from perception and feature extraction to aerodynamic control and operation. It is also unveiled that the reliability and trust of ML in UAV operations and applications require significant attention before full automation of UAVs and potential cooperation between UAVs and humans come to fruition

Machine Learning-Aided Operations and Communications of Unmanned Aerial Vehicles: A Contemporary Survey

Harrison Kurunathan, Hailong Huang, Kai Li, Wei Ni, and Ekram Hossain, Fellow, IEEE

Abstract—Over the past decade, Unmanned Aerial Vehicles (UAVs) have provided pervasive, efficient, and cost-effective solutions for data collection and communications. Their excellent mobility, flexibility, and fast deployment enable UAVs to be extensively utilized in agriculture, medical, rescue missions, smart cities, and intelligent transportation systems. Machine learning (ML) has been increasingly demonstrating its capability of improving the automation and operation precision of UAVs and many UAV-assisted applications, such as communications, sensing, and data collection. The ongoing amalgamation of UAV and ML techniques is creating a significant synergy and empowering UAVs with unprecedented intelligence and autonomy. This survey aims to provide a timely and comprehensive overview of ML techniques used in UAV operations and communications and identify the potential growth areas and research gaps. We emphasize the four key components of UAV operations and communications to which ML can significantly contribute, namely, perception and feature extraction, feature interpretation and regeneration, trajectory and mission planning, and aerodynamic control and operation. We classify the latest popular ML tools based on their applications to the four components and conduct gap analyses. This survey also takes a step forward by pointing out significant challenges in the upcoming realm of ML-aided automated UAV operations and communications. It is revealed that different ML techniques dominate the applications to the four key modules of UAV operations and communications. While there is an increasing trend of cross-module designs, little effort has been devoted to an end-to-end ML framework, from perception and feature extraction to aerodynamic control and operation. It is also unveiled that the reliability and trust of ML in UAV operations and applications require significant attention before the full automation of UAVs and potential cooperation between UAVs and humans come to fruition.

Index Terms—Unmanned Aerial Vehicle (UAV), Artificial Intelligence (AI), Machine Learning (ML), UAV operations, data collection, and communications

ACRONYMS

ΑI	Artificial Intelligence
ARD	Automatic Relevant Detection
AoI	Age of Information
CNN	Convolutional Neural Network
CPS	Cyber Physical Systems
CPU	Central Processing Unit
DDPG	Deep Deterministic Policy Gradient
DNN	Deep Neural Network
DRL	Deep Reinforcement Learning
DL	Deep Learning
DQN	Deep Q Network
ESN	Echo State Network
GA	Genetic Algorithm
GAN	Generative Adversarial Network
	son Kurunathan is with CISTER - Research Centre in Real-Time

- Embedded Computing Systems, Porto, Portugal (E-mail: jhk@isep.ipp.pt). K. Li is with the Division of Electrical Engineering, Department of Engineering, University of Cambridge, CB3 0FA Cambridge, U.K., and also with Real-Time and Embedded Computing Systems Research Centre (CISTER), Porto 4249-015, Portugal (E-mail: kaili@ieee.org).
- H. Huang is with the Department of Aeronautical and Aviation Engineering, The Hong Kong Polytechnic University, Hong Kong (E-mail: hailong.huang@polyu.edu.hk).
- W. Ni is with the Commonwealth Scientific and Industrial Research Organization (CSIRO), Sydney, Australia (É-mail: wei.ni@csiro.au).
- E. Hossain is with the Department of Electrical and Computer Engineering, University of Manitoba, Canada (E-mail: Ekram.Hossain@umanitoba.ca).

GMM	Gaussian Mixture Modeling
GPH	Graphics Processing Unit

GWR Geographically Weighted Regression

IoT Internet of Things

ITS Intelligent Transport System

LM Levenberg Marquardt LoS Line-of-Sight

LR Linear Regression

LSTM Long Short Term Memory

LTE Long Term Evolution **MEC** Mobile Edge Computing

MLMachine Learning

Multi Layer Perceptron **MLP MPC** Model Predictive Control

NIR Near Infra Red

OSL Optimal Strategy Library

PID Proportional Integrative Derivative

OoS **Ouality of Service**

RNN Recurrent Neural Network

RLReinforcement Learning **RSS** Received Signal Strength

R-CNN Recurrent Convolutional Neural Network

SfM Structure from Motion

SINR Signal to Noise plus Interference ratio

SNN Spiking Neural Network SNR Signal-to-Noise Ratio

STDP Spike Time Dependant Plasticity

SVM State Vector Machine UAV Unmanned Aerial Vehicle
VTOL Vertical Take Off and Landing
WPT Wireless Power transfer

1 Introduction

With their excellent mobility, versatility, and ability to cover wide and harsh environments, unmanned aerial vehicles (UAVs) have been increasingly proliferating with extensive applications, as shown in Fig. 1. The Global UAV Market has been projected to grow at a cumulative rate of 19.9%, and generate a revenue of \$55.649 billion from 2020 to 2027 [1]. In the past, UAVs were primarily used for surveillance and reconnaissance in military applications [2], [3], [4]. With the new trends in aerial photography and monitoring over the past decade [5], UAVs have started to enable many civil and commercial application domains. For example, UAVs have been increasingly implemented in several monitoring domains [6], such as marine [7], [8], traffic [9], [10], public safety [11], [12], [13], and agriculture [14]. UAVs are also extensively considered to extend the connectivity and coverage of terrestrial communications systems, for example, mobile cellular systems. They can serve as aerial cellular base stations (BSs) [15], [16] or mobile repeaters and transponders [17], [18] with radio transceivers to offer connectivity and data services to users on the ground [19], or deliver confidential messages [20].

In the emerging application of mobile edge computing (MEC), UAVs are considered to play the role of mobile computing servers, providing a cost-effective alternative to expensive physical computing infrastructure [21]. This is attributed to the fact that commercially available UAVs are increasingly computationally capable and equipped with compact central processing unit (CPU) and graphics processing unit (GPU) modules [22]. For instance, UAVs can act as micro BSs and provide edge computing resources, by dynamically moving over remote locations, where data coverage is required, and computing resources need to be provided on-demand [23], [24]. UAVs have been used as a solution to support wireless networks during congestion, especially in scenarios where the region has high traffic peaks due to the temporal and spatial flow of users. ML algorithms have been deployed to predict the strength and quality of mobile networks and aid in real-time resource allocation in regions suffering from the congestion effect caused by the high density of users. UAVs act as mobile computing servers that allow computationally restrictive ground devices, e.g., internet-of-things (IoT) devices, to offload their computationally intensive applications. The optimization of the UAV trajectory and radio transmission power of the ground devices contributes to maximizing the different performance metrics of the offloaded computing applications [22], [25]. By dispatching and placing the UAVs at carefully selected locations, it is possible to increase the throughput, coverage, and spectral efficiency.

In recent years UAVs have been vital in providing a communication infrastructure in the aftermath of a disaster [26], [27]. UAVs equipped with communication equipment can be deployed to provide temporary communication infrastructure, enabling communication between rescue workers,

victims, and emergency responders. Apart from conduction aerial surveys over the disaster affected areas, they can be used to establish communication, delivering equipments, and assisting in rescue operations.

1.1 Objectives of UAV Data Collection and Communications

UAVs have also been increasingly employed for data collection or forwarding in remote, human-unfriendly environments, where conventional terrestrial communication infrastructures relying on persistent power supplies are unavailable or unreliable [28]. In particular, one or multiple UAVs hover over a geographical entity to capture and process images or data from the ground sensors [29], [30]. Each UAV can adjust its flight trajectory and altitude to physically approach a ground node, enjoying an excellent line-of-sight (LoS) radio connection to improve the data rate and save the energy of the ground node [31].

The typical objectives of UAV-assisted data collection and communications include, but are not limited to,

- Richness of collected data: The richness of collected data can be interpreted as system throughput; or in other words, the capability of the UAVs to collect data. By exploiting the richness of data, data-driven approaches have been increasingly adopted to optimize the design, operation, and maintenance of cyber-physical systems (CPS), such as smart city [32] and intelligent transport systems [33], [34]. The value of data is increasingly recognized [35]. It is important to minimize the data loss during the collection and processing of data, thereby retaining useful information and avoiding rare features from being overlooked [36].
- Freshness and timeliness of collected data: While freshness apparently adds value to data [37], timely collection of data is crucial for systems relying on UAVs to deliver data, such as systems deployed in remote, human-unfriendly environments. This is due to the finite batteries and buffers of devices in those systems [38]. Many IoT devices deployed in remote, human-unfriendly environments are (re)charged by renewable energies scavenged from ambient sources, such as polar power and wind, which are unreliable and can experience unexpected shortages [39], [40]. Delayed data collection would not only cost the freshness of the data but lead to buffer overflows and subsequently data losses [41].
- Representativeness of collected data: Apart from
 the richness and freshness, the representativeness of
 data is critical to many data analytics and modeling
 activities [42]. The representativeness refers to the resemblance of collected data to the entire dataset [42].
 It is important to avoid the well-known overfitting
 problem during data analytics and modeling.
- Reliability and dependability: Reliability is often measured by the outage probability of transmissions and heavily depends on the propagation channels [43]. Reliability can have a strong impact on

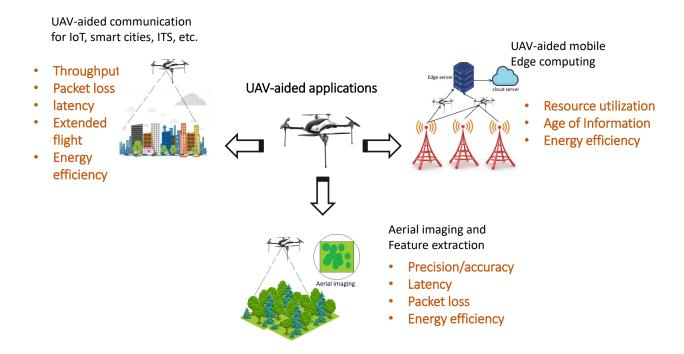


Fig. 1: The paradigms of UAV-assisted IoT that demand variable quality-of-services ranging from guaranteed reliability, minimal latency, the freshness of information, and energy efficiency.

the throughput and freshness of delay-sensitive data, while data is sensitive to delays in many UAV-assisted communications and data collection scenarios. This is because the UAVs can quickly fly out of a node's communication coverage and the node must withhold its transmission until the next opportunity when the UAVs approach or pass by.

1.2 ML for UAV Operations

Machine learning (ML) enables systems to learn from data, creates data-driven solutions, and has been increasingly applied online in distributed settings [44]. By associating UAVs with ML, it is possible to add functionalities like processing images for classification and segmentation, deciding the trajectories of the drone, caching, scheduling, and monitoring [45]. With ML helping around controlled mobility, trajectories, and adjustable altitudes, UAVs have become a suitable candidate for enabling various IoT paradigms that need an additional layer of artificial intelligence (AI) [46], [47]. Several application domains can sometimes feature a dependent behaviour or be individual domains. For instance, applications can utilize online perception from the UAV imagery and then utilize it towards trajectory planning [48]. Also, ML can be solely used for the purpose of domains like regeneration of features and interpretation [49]. Capabilities such as feature extraction and prediction add a layer of AI to the existing UAV-enabled monitoring applications.

The integration of ML into UAV platforms provides many opening opportunities and new methods in various domains, such as real-time monitoring, data collection and processing, and prediction in computer/wireless networks, smart cities, military, agriculture, and mining. It is reported in [50] that the UAV and ML research for smart cities and military use was accelerated by 40% in 2019. It is also revealed that the UAV and ML research in other sectors, such as agriculture, maritime monitoring, and infrastructure monitoring, displays constant growth. The incorporation of ML in these UAV-assisted applications can help improve the quality of many applications and services.

ML has been used for resource management and trajectory optimization of UAVs [51], [52], [53], [54], e.g., to extend the UAVs' cruise time. ML-based stochastic computational offloading practices, e.g., [55], have been used to improve the real-time resource allocation of MEC. Real-time resource allocation algorithms have been used to maximize energy efficiency by optimizing the energy-harvesting time and power control for the considered communication embedded in UAVs [56]. ML has also been employed for the joint optimization of the UAV's flight path, radio emission power, and cached contents, striking a balance between energy efficiency and latency [57], [58], [59]. ML frameworks, such as those developed in [60] and [61], have been used to optimize the UAV's flight route and coordinate the ground sensors' data transmissions to maintain the freshness of data; or in other words, to minimize the age of information (AoI).

ML models can be vulnerable to attacks, such as data poisoning, adversarial attacks, and model stealing [62]. An attacker could manipulate the data used to train the ML model, or modify the inputs to the model during operation, causing the UAV to perform actions that are not intended.

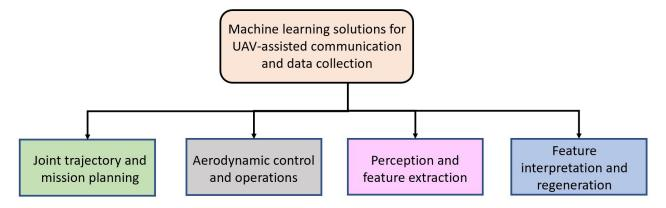


Fig. 2: Four key components of UAV control and operations: UAV perception and feature extraction, feature interpretation and regeneration, trajectory and mission planning, and aerodynamic control and operation, to which ML techniques can considerably contribute.

Therefore, there is a need to implement security measures not limited to secure communication protocols, encryption of data and models, and robust authentication mechanisms. Efficient monitoring of the UAV behavior and the underlying ML algorithms can help to detect and respond to potential security threats.

With predictive, mapping and regenerative capabilities, ML-aided UAVs can aid in several domains of disaster management, such as disaster detection where the regions that are prone to disaster and are in need of relief measures can be detected [63], disaster mapping where the disaster regions can be mapped and reconstructed [64], weather and climate change prediction to provide an early alarm in case of a disaster [65], and disaster behavior prediction to predict the spread and direction of disasters, such as forest fires [66].

In real-time decision-making applications, ML algorithms can be trained to detect and recognize objects, which helps the UAV systems adapt their trajectories and resource allocation in real time. This capability to adapt the decisions in real-time allows the UAVs to navigate through complex environments and avoid obstacles with little to no human intervention. Moreover, the ML algorithms are capable of detecting anomalies in the data collected from sensors at the UAV, allowing for quick identification and fast response to potential counterfeits or security issues.

In line with the integrity of the data in a UAV-enabled data collection and communication system, ML algorithms can be used to analyze images and data collected by UAVs, allowing for faster and more accurate identification of patterns, anomalies, and trends [67]. With respect to reliability and adaptive real-time decision-making, ML algorithms are used to process and analyze data collected by UAVs in real-time, allowing for real-time decision-making and adapting the actions to changing conditions [68]. ML algorithms can also analyze historical data and predict future trends, thus allowing proactive decision-making and planning [69]. ML algorithms can further customize the data collection processes by the UAVs to retain the freshness and richness of the data (i.e., the representativeness) of the data [70].

ML algorithms are used to analyze the richness of data obtained from the UAVs. Specifically, UAVs capture a vast amount of data, such as high-resolution images, videos, and

sensor readings, that can be used to train and test ML models [71], [72]. ML algorithms can efficiently process this UAV data for various applications, including object detection and classification from UAV imagery, tracking and classification to categorize objects based on their characteristics [73]; and prediction for applications like forecasting weather conditions [65], crop yields [74], or traffic congestion [75] based on the UAV data collected over time. Several works have been in the literature where ML models have aided UAV application domains despite having minimal *a-priori* data to train on [76].

Ensuring data representativeness is critical in UAV data collection for developing ML models. Factors, such as the use of appropriate sensors and cameras for the mission, determining the optimal flight path, and selecting the appropriate sampling frequency, affect heavily the representativeness of data [77], [78]. Several DRL-based ML models aid in the data collection process [79], [80], addressing the potential biases among different subsets of training data to ensure data representativeness.

The freshness of data is another crucial factor in the application domains that include taking real-time decisions like UAV navigation and control [81]. Real-time data processing enables faster and more accurate decision-making and is particularly useful when dealing with time-critical applications, such as UAV-enabled disaster management [82]. With the refreshed data, ML models can remain up-to-date. This can be achieved by continuously training the model whenever new data is available to capture the change to the environment. Continuous learning methods can be used to update the model without the need to retain the entire model [83].

Reliable ML models produce consistent results across multiple datasets even under different conditions. It is mandatory to ensure that the model is not overfitting to its training data and can generalize well to new data [84]. Novel ML techniques, like SNN, help to accurately analyze the datasets and ensure the reproducibility and generalization of the results [85]. Reliability as an objective includes ensuring the safety of the UAV and its surroundings and also considers the ethical and legal implications of the predictions made by ML models.

TABLE 1: Performance metrics and ML solutions

Performance Indicators	ML solutions
Age of Information	Trajectory planning, node selection
Communication reliability	Backhaul, fronthaul caching
Energy efficiency	QoS-based cruise control
Resource utilization	Computational offloading
Image resolution	Feature extraction
Accuracy	Prediction and classification
Packet loss	QoS-based data collection
Security	Adversarial learning

In Table 1, we present prominent performance indicators of UAV-aided applications and their potential ML solutions. In what follows, we provide a brief discussion on the ML solutions to meet these performance requirements. To this end, it is of prominent importance and urgency to develop a taxonomic analysis of ML applications to enhance UAV operations and communications.

1.3 Key Components of UAV Operations and Communications

To achieve the objectives of UAV operations and communications, it is imperative to holistically design and optimize UAVs' trajectories and data collection schedules. This would require the UAVs to understand the operating environment and data demand, comply with the aerodynamics and energy availability of the UAVs, and allow the UAVs to adjust their speed, heading, elevation dynamically, and acceleration, adapting to the changing environment and demand. It is also vital to model the environment to ensure a stable cruise. Consequently, UAV operations and communications involve the following four major components:

- Joint trajectory and mission planning, including multi-UAV cooperation;
- Aerodynamic control and operation, i.e., refine the online operations of individual UAVs;
- Perception and feature extraction, i.e., understand the environment;
- Feature interpretation and regeneration, i.e., digitize, interpret and model the environment.

This procedure is shown in Fig. 2.

1.4 Contributions of This Paper

This paper presents a comprehensive overview of ML techniques specially designed for UAV applications, as well as their advantages and drawbacks under different UAV-aided operations and communications. Specifically, the survey paper categorizes the UAV-compatible ML techniques holistically based on the performance metrics that they are designed against, and the applications that they embrace in support of feature extraction, environment modeling, UAV control, and data collection of UAV operations, as depicted in Fig. 2. The gaps and opportunities of existing studies are identified.

The key contributions of the survey are as follows.

- We provide an in-depth review of all existing surveys and technical research related to ML-assisted UAV applications and operations;
- We provide a comprehensive application analysis of critical ML techniques and discuss their advantages and drawbacks in regard to their applications to feature extraction, environment modeling, UAV control, and data collection of UAV operations;
- We provide a detailed outlook of significant challenges and open issues in applications of ML to UAVassisted communications and operations.

Important findings include, but are not limited to, the following:

- Novel ML techniques with augmented functionalities and a combination of different ML techniques have been introduced over the last decade to meet the performance demands of UAV-aided applications.
- While convolutional neural network (CNN) is predominately applied to UAV image processing, lowpower ML techniques, such as spiking neural network (SNN), have started to demonstrate their applicability, especially in online operations.
- Deep reinforcement learning (DRL) techniques with continuous action spaces, such as policy-based deep deterministic policy gradient (DDPG), are increasingly demonstrating their potential for online UAV flight control and communication scheduling. They can concatenate with other DL modules, such as recursive neural network (RNN), to enhance feature extraction and accelerate exploration and exploitation.
- While there is a significant effort in creating ML modules to support feature extraction, environment modeling, planning and scheduling, and control and operation, little to no effort has been devoted to creating an ML-based end-to-end control solution from feature extraction to planning, control, and operation.
- Little consideration has been given to quantifying the reliability and trustworthiness of ML modules in UAV operations and applications.

Every ML technique is unique and supports one or more performance metrics demanded by different UAV-aided applications. Generally, supporting one specific performance or function can result in undesired trade-offs on other aspects. Layers of AI on these ML-enabled applications can help alleviate the trade-offs. It is important to provide a balanced view of two major features, namely, the state-of-theart ML algorithms, and the application domains supported by the ML algorithms, as is done in this survey. This is the key differentiator of this survey from the existing reviews typically featured with particular UAV applications of ML techniques, as discussed in Section 3.

It is worth mentioning that this survey reviews over 300 recent research papers on the latest specially designed, UAV-compatible, ML techniques in support of UAV operations and communications, including but not limited to, SNN, R-CNN, double-looped RNN, multi-agent DRL, and double DQN.

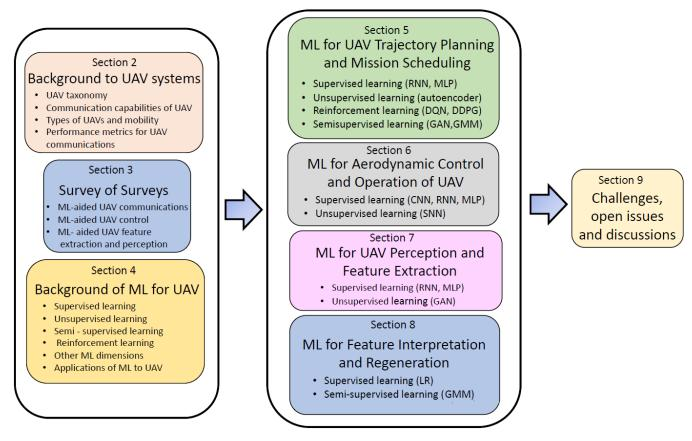


Fig. 3: The organization of this paper.

This survey provides a combined overview of the supervised, unsupervised, and reinforcement learning architectures. We endeavor to encapsulate a broader umbrella of applications pertaining specifically to UAV-aided operations in terms of trajectory, mission planning, aerodynamic control (mobility control), feature extraction, and perception. We also provide a detailed discussion on some prominent challenges and open issues in this field.

1.5 Organization of This Survey

The rest of this paper is organized as follows. In Section 4, we discuss the ML tools for UAV operations and communications. From Section 7 till Section 6, we segregate the ML techniques into their respective application domains. Specifically, we cover trajectory and mission planning in Section 5, aerodynamic control and operation in Section 6, UAV perception and feature extraction in Section 7, and feature interpretation and regeneration in Section 8. Section 9 outlines the open scopes and remaining challenges of ML's applications to UAV operations and applications, followed by concluding remarks in Section 10. In Fig. 3, we provide a detailed organization of this survey.

2 BACKGROUND TO UAV SYSTEMS

2.1 UAV Taxonomy

UAV systems can be categorized into two types, the single UAV systems, and the multi UAV systems [86], [87]. In a single-UAV system, the entire mission will rely on a

single UAV. In a multi-UAV scenario, UAVs in a swarm can facilitate the mission. More UAVs can cover a larger geographical area within a shorter time than their single UAV counterparts. Multi-UAV systems also have the capability to process tasks in parallel, speeding up the mission completion time. Single-UAV systems must maintain constant communication with the ground infrastructures or the operator. In a multi-UAV system, one specific coordinating UAV can communicate with the ground and forward the messages to other UAVs [88].

2.2 Communication Capabilities of UAV

In accordance with the guidelines from the International Telecommunication Union (ITU) [89], [90], a UAV must be able to communicate in three different ways. Firstly, communication for UAV command and control must be possible. This includes the telemetry report (e.g., the flight status from the UAV to the ground pilot), signaling from the ground to UAVs (e.g., attitude control data), and updates from the ground for autonomous UAVs. Attitude control is the process of controlling the orientation of the UAV in accordance with an inertial frame of reference or other entities along the UAV trajectory. Secondly, communication for air traffic control (ATC) relay ensures the safety of traditional manned aircraft from any UAVs in the same fly zone. This communication is critical in the presence of higher densities of air traffic. Finally, communication aiding collision avoidance supports sensing and avoiding any obstacle with a sufficient safety distance in the cruise line [91].

2.3 Types of UAVs and Mobility

UAVs can be classified by the flight system adhered to or by the rotors in the flight system. Some of the common types of UAVs include Vertical TakeOff and Landing (VTOL) UAVs, fixed-wing UAVs, and hybrid VTOL UAVs.

VTOL UAVs can be further classified based on the number of rotors: single-rotor UAVs [92] and multi-rotor UAVs [93]. Single-rotor UAVs have a similar structure to helicopters in design. This type of UAV comprises one single rotor that acts as the wing helping in elevation, and a tail rotor for controlling the direction and stability. It can be very energy-efficient as it has to support only one rotor, and this can improve the cruise time of the UAV. However, they are less stable than their multi-rotor counterparts. Multirotor UAVs have more than one motor. They can be tricopters (three rotors), quadcopters (four rotors), hexacopters (six rotors), and octocopters (eight rotors), among others. They provide great control over the position and framing on air, thus making them suitable for many applications such as photography. These UAVs support multiple degrees of axes and rotate on their own axis. One disadvantage of this type of UAV is the limitation in flight time [94].

Fixed-wing UAVs [95] have rigid wings extending toward two sides of the body of the UAVs and resemble an aeroplane. Unlike rotor-based UAVs, they utilize energy to move forward. They are utilized for cruising over long distances covering a larger geographic area for hours. Landing is tougher for these UAVs than it is for their rotor-based counterparts.

Hybrid VTOL UAVs [96] combine the characteristics of fixed-wing and rotor-based designs. These VTOL UAVs have rotors attached to the fixed wings. The rotor blades of the UAVs create a vertical thrust like a large propeller. This thrust enables the UAV to take off, land vertically, and hover. The wings allow the UAV to glide and enable pitch (i.e., rotation around the front-to-back axis), roll (i.e., rotation around the side-to-side axis), and yaw (rotation around the vertical axis) motions. These UAVs are more manoeuvrable than fixed-wing UAVs and can fly longer than typical multirotor UAVs.

2.4 Performance Metrics for UAV Communications

The following performance metrics are commonly used in UAV-assisted communications systems. These performance metrics play a major role in defining the actions taken by ML strategies.

Spectral and Energy Efficiency: Effective throughput or spectral efficiency is one of the most commonly desired features in UAV-assisted communications, alongside energy efficiency [97]. However, the spectral and energy efficiencies are direct trade-offs of each other. Throughput ensures reliable communication and energy consumption in UAVs can be considered as one of the key factors for the execution of missions as it can have a direct impact on other QoS, such as latency and the safety of the UAV itself. The depletion of the UAV battery can be due to several factors, such as weather, the speed of the UAV, the power consumption for trajectory alignment, and manoeuvring. There is a demand for models that optimize the energy consumption of UAVs

while transmitting or receiving information and maintain an efficient throughput [98].

Age of Information (AoI): AoI quantifies how fresh or new the data is at the UAV. AoI measures the time lapse since the latest reception of the packet update at an information recipient [70]. The freshness of data can help in providing optimized control and better reliability. The trajectory of the flight plays a key role in determining the freshness of the information collected. However, the UAV and the ground network have to compromise regarding power efficiency and data transmission latency to obtain fresh data. This can be alleviated by careful trajectory planning and sensor selection during data collection.

Reliability: Communication reliability is typically measured by the signal-to-noise ratio (SNR) [99], signal-to-noiseplus-interference ratio (SINR) [100], or outage probability [101]. Different from other radio systems where reliability is primarily subject to the fading conditions of wireless channels and the mobility of the transmitter or receiver, the reliability of UAV-assisted communication systems can deteriorate because of jitters due to the inherent random wind gusts. This can result in an angle ambiguity, where the information beams between the UAV-mounted base station and the user equipment can be misaligned. This gives rise to a need for techniques to predict the angles between the UAV and the user equipment so that the UAV and the user equipment can prepare the transmit and receive beams in advance. However, there can be some trade-offs in terms of delay and energy efficiency to establish reliable transmission.

Resource Utilization: Due to the limited resources (i.e., limited bandwidth, limited energy of each node) in the system, there is a demand to efficiently allocate the limited resources to improve the total data transmitting rate. This raises a need for learning techniques that can understand the environment and allocate resources accordingly. To efficiently utilize the bandwidth, resource allocation techniques are needed to dynamically select caching contents and allocate transmission channels through learning [102].

3 SURVEY OF SURVEYS

Some earlier studies review more general applications of UAVs to communications, networking, and data collection, where the UAVs are controlled in more traditional ways, such as control theory or conventional optimization. The challenges in UAV communication have been discussed in several works such as [103], [104], [105], [106] and [107]. Some of the heavily featured challenges include cybersecurity threats, demand for energy efficiency, stable communication, and monitoring. The survey in [108] provides a tutorial overview on UAV communications, emphasizing integrating UAVs into fifth-generation (5G) communications and future cellular networks. A few general surveys [109] and [110] discuss experimental results from UAV-aided applications, multi-UAV projects, testbeds, and simulation environments. There have been some surveys pertaining to the area of UAV channel modeling. For instance, the studies [111] and [112] focus on air-to-ground channel measurement campaigns and modeling practices, and provide a survey of channel measurement methodologies and characterization

efforts. The survey in [113] presents a comprehensive view of UAV communications pertaining to aeronautical channel modeling in line with the specific aeronautical characteristics and scenarios. The authors in this work provide a design guideline for managing the link budget of UAV communications with respect to the link losses and channel fading effects. The authors of [114] emphasize software-defined networking (SDN)-enabled UAV-assisted systems in UAV-assisted cellular communications, monitoring, and routing; and reveal that the usage of ML approaches helps alleviate many challenges in these networks.

The surveys in [115], [116], and [117] showcase how ML aims to have the ability to build models that can process and relate information. Novel ML techniques, such as representation learning, deep learning, distributed and parallel learning, transfer learning, active learning, and kernel-based learning, have enabled big data processing [118]. UAVs present us with a wide variety of applications that can benefit from the capabilities of ML. Several surveys, e.g., [119], [120], [121], showcase the prowess of ML in several application domains such as speech recognition, IoT, computer vision, bio-surveillance [122], [123], robotic control, and empirical experiments [124], [125]. A brief summary of notable ML surveys is provided in Table 2.

Paper and year	Applications covered	ML techniques covered
[115] 2018	Multimodal ML	RNN CNN
[116] 2018	Predictive modeling perception	SVM
[117] 2018	IoT, Data analysis	K means Distributed ML
[118] 2016	Big data Processing	Transfer learning Meta learning DNN
[119] 2017	Speech recognition computer vision, perception	SVM ANN CNN
[120] 2018	Traffic prediction QoS management	ANN CNN DNN
[121] 2021	Robotics	Supervised learning Unsupervised learning
[124] 2018	Feature extraction	DNN
[125] 2018	Feature extraction	ANN

3.1 ML-Aided UAV Communications

Several papers have been devoted to reviewing the status quo of ML's applications to UAV communications and control, particularly emphasizing channel modeling, security, resource management, path planning, control, and navigation. Existing surveys, such as [126], [127] and [128], provide a detailed survey of several ML frameworks that have been deployed for UAV-assisted communications. They target at functional aspects, including channel modeling, positioning, and security. The surveys presented in [129] and [130] expose some security challenges in interference suppression,

hand-off assistance, cyber-physical risks, and identity and information authentication.

Technologies that are used to realize UAV-aided communications, such as AI, ML, DRL, MEC, and software-defined networks (SDN), have been surveyed in [131], where joint optimization problems for enhancing UAV system efficiency have been reviewed. The survey in [132] focuses on UAV-centric ML solutions to UAV-aided communication, which elaborates on the various roles that UAVs can play in the context of collaboration, cooperation, and changing network dynamics. The domain of UAV-enabled MEC and the need for UAVs' cooperation in 5G/6G networks are also covered in [132].

3.2 ML-Aided UAV Control

Recent ML-aided UAV communication papers predominantly focus on DRL due to its prowess in supporting online path planning and navigation. The surveys presented in [133] and [134] aggregate RL techniques under three application domains, namely, path planning, navigation, and control, and provide interesting simulation results on the average reward of several DRL techniques for hovering, landing random way-point, and target-following tasks. Another survey [135] overviews the applications of DRL techniques from a network perspective, such as network access control, smart caching, MEC, cyber security, physical connectivity, resource management, and information collection. There are also survey works, such as [136] and [137], that pinpoint fundamental design challenges of multi-UAV systems and UAV-aided cyber-physical systems (CPS). They explore interesting aspects of UAV applications, such as target monitoring and tracking, auto-piloting and navigation, and image processing by employing ML techniques.

3.3 ML-Aided UAV Feature Extraction and Perception

The survey in [138] showcases techniques for mapping island vegetation from UAV images. In particular, they evaluate the ML approach using CNN to leverage spatial information from the UAV images within the architecture of the learning framework. Thanks to the aerial monitoring capabilities of UAVs, they are extensively used in surveillance applications. In line with traffic management, parking lot management, and facilitating rescue operations in disaster zones and rugged terrains, the detection of on-ground vehicles is becoming a vital spot for UAV applications. The survey in [139] presents a survey of deep learning techniques for performing on-ground vehicle detection from aerial imagery captured using UAVs, where the approaches taken for improving the accuracy and alleviating the computation overhead and their optimization objective are summarized and discussed.

Table 3 lists and categorizes the existing surveys on UAVs based on their applications and performance indicators covered. Table 4 covers the existing surveys of ML applications to UAV-aided communications and operations, but does not focus on how ML could aid the applications covered. The surveys in Table 5 predominantly cover a specific usage of certain ML techniques for specific UAV applications. In this survey, we aim to provide a broader view of the applications of ML in the context of UAV operations

by offering reasoning, advantages and drawbacks towards the usage of specific ML techniques for an application.

4 BACKGROUND OF ML FOR UAV APPLICATIONS

ML algorithms can be classified based on using datasets to extract data and how the models are trained. It is necessary and efficient to organize the ML algorithms with respect to learning methods when one needs to consider the significance of the training data and choose the classification rule that provides a greater level of accuracy. Some of the common ML techniques which have been used for UAV operations and communications are described below.

4.1 Supervised Learning

Convolutional Neural Network (CNN): CNN is a commonly used ML technique for feature extraction that allows for generating high-dimensional feature images from the raw sensor data acquired for the IoT system. Due to its support for feature extraction functionalities, CNN is commonly used for classifying images, image, and video recognition, analyzing medical images, computer vision, and language processing. In a CNN, images are represented in the form of matrices. Then, they are multiplied by each other to obtain an output from which the image features are extracted.

The CNN architecture comprises three layers: a convolution layer, a pooling layer, and a connection layer [73]. The convolution layer detects various features from input images. A primary convolution is carried out between the input image and a filter. The output of this convolution is the feature map that provides us with information about the image, such as the edges and corners [140]. As convolution can incur high computational costs, pooling is done to decrease the size of the convoluted feature map. In order to achieve this, the connections between the layers and independently operating on each feature map are reduced. The input images from the convolution and pooling layers are flattened and fed to the connected layer. This flattened vector then goes through one or more connected layers to have a classification in the images.

Recurrent Neural Network (RNN): The main advantage of RNN is that it can model a data sequence, generally in time series, by assuming that one sample is dependent on the previous one. The recurrent structure of these networks results in a long time for training. In general, the training time for RNNs is much longer than those of feed-forward networks. Also, implementing RNNs can be challenging since they require calibrating the previous outputs and the current inputs into a state change function per node.

Multilayer Perceptron (MLP): A perceptron is an algorithm under supervised learning. It is very useful for classifying linearly separable datasets. It is usually used in binary classifiers in which it is decided whether an input belongs to a specific class. A perceptron can be considered a single-layer neural network with input values, weights and biases, net sum, and an activation function. An MLP can classify datasets that are not linearly separable. As

shown in Fig. 4, a traditional MLP comprises an input layer, an output layer, and multiple hidden layers between them. The inputs move forward through the MLP by taking the multiplication of the input with the weights existing between the hidden and the input layers. An MLP uses an activation function at every layer. The output defined at every step is pushed forward using the activation function. The MLP uses backpropagation for training along with its multiple layers.

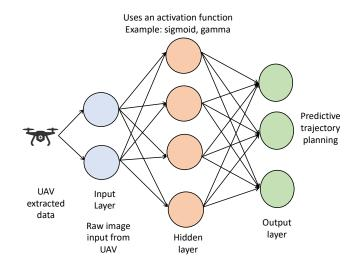


Fig. 4: An illustration of the layers of an MLP with an activation function in the hidden layers that can vary based on the user's inputs.

Linear regression: The idea of linear regression revolves around finding the linear relationship between the dependent and independent variables. The key objective of linear regression models is to find the best fit linear line and the optimal values of intercept and coefficients, such that the error is minimized [141]. The regression error can be defined as the difference between the actual and predicted values, and the goal is to reduce this difference. The training is accomplished to obtain the best fit, where the error between predicted and actual values is minimized [142].

Meta-learning: Meta-learning learns from the outcomes of other learning techniques, also known as metadata. This metadata includes the characteristics of the learning problem, characteristics of the underlying algorithm properties, and even the patterns derived from the learning experiments. This method is model-agnostic and applies to learning problems related to classification and regression. The goal of the trained model under meta-learning is to learn a new task fast, even if the new data available for training is minimal [143]. Meta-learning has been used for trajectory planning by learning the dynamic networking environments [143], [144].

4.2 Unsupervised Learning

Generative Adversarial Network (GAN): In a GAN, two neural networks compete with each other in the form of a

TABLE 3: Existing surveys on the application of UAVs

Paper	Short description	Performance metrics	Application covered	
[103]	Survey on the issues	Reliability, mobility,	Communication	
2015	that hinder the stability of UAV network	energy consumption	Communication	
[109]	Survey on applications	Connectivity, adaptability,	Communication,	
2016	of UAVs for civil applications	safety, security, scalability	aerial imaging	
[104]	A review on cybersecurity vulnerabilities	Security	Control-based	
2017	for unmanned aerial vehicles	Security	applications	
[112]	A survey of channel modeling for	Packet loss, reliability	Communication	
2018	UAV communications	Tacket 1055, Tellability	Data collection	
[105]	A survey of wireless charging	Energy efficiency	Imaging	
2018	techniques for UAVs	Energy efficiency	Communication	
[111]	A survey of air-to-ground propagation	Packet loss, throughput	Communication,	
2019	channel modeling for unmanned aerial vehicles	racket 1055, tilloughput	data collection	
[107]	Comparison of multiple theoretical	Reliability, energy efficiency	Imaging,	
2019	and applied contributions in UAV-WSN	Renability, energy emelency	communication	
[106]	Survey on UAV cellular communications,	Security	Communications	
2019	regulations and security challenges	Security	Communications	
[110] Survey	Survey of UAVs communication networks	Security, mobility, reliability	Data collection,	
2020	Survey of OAVS confindingation networks		monitoring, tracking	
[35]	Survey on SDN oriented	throughput, computational delay	communications	
2020	UAV-assisted systems.	anoughput, computational delay	monitoring	

zero-sum game, where the gain of an agent is the loss of the other [145]. As shown in Figure 15, the basic structure of a GAN comprises a real dataset, and random fake data is provided to the discriminator to be analyzed and to meet the condition [146]. GAN is typically used to discover and learn regularities or patterns in input data, where a generative network and a discriminative network are trained simultaneously in an adversarial manner [67].

Spiking Neural Network (SNN): Unlike the MLP models that periodically propagate information, spiking neural networks (SNNs) use the concept of spikes, which are discrete events along a timeline (Fig. 5). The spikes can be determined by differential equations that represent various biological processes, the most critical part of which is the membrane potential of a neuron [147]. A spike occurs when the neuron reaches its potential. The SNNs have the capability of processing spatio-temporal data. The neurons are locally connected and process a large quantity of input data. Spikes allow temporal data to be processed without the extra complexity, as opposed to RNNs [148].

Autoencoder: Autoencoders are composed of an encoder network and a decoder network that aims to minimize the training error between input data and the reconstruction of the input data. To achieve the equality of target values and the input data, the encoder network aims to transform the input signal into a low-dimensional code, while the decoder network is used to reconstruct the data from the code.

4.3 Semi-Supervised Learning

Semi-supervised learning combines small quantities of labeled data and large quantities of unlabeled data during training. When unlabelled data are utilized with a small amount of labeled data, the overall learning accuracy can be significantly improved. Semi-supervised learning combines the features of clustering and classification algorithms. Clustering is an unsupervised ML technique that groups data based on their similarities. This clustered data is labeled and used to train a supervised ML model for

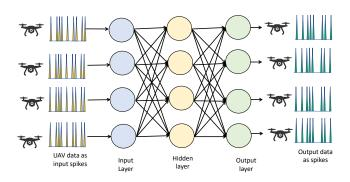


Fig. 5: An illustration of SNN providing the UAV output in the form of data spikes which are discrete events along the timeline.

classification.

K-means clustering: K-means clustering takes a number *K* as the input, groups samples one after another into the nearest cluster, and repeatedly determines the centroids of the clusters. Originally designed to be unsupervised learning, K-means clustering has been increasingly used as a semi-supervised learning technique to improve its clustering accuracy with the assistance of some training data. In the event of convergence, the input data is grouped towards a centroid and does not change position with further training. K-means has been used to process images. For example, it labels pixels based on color information for rice yield estimation in [149]. The area of the rice grains is then calculated from the clustered images. K-means clustering is easy to implement because it classifies a given dataset according to the distance information. However, since only the distance information is used for clustering, it has a high probability of producing unbalanced clusters. Specifically, the number of elements in a cluster depends on the distribution of the elements. Some clusters could be large while others are small when the elements are non-uniformly distributed.

TABLE 4: Existing surveys on the applications of ML to UAV-assisted communications

Paper and year	Short Description	Performance metrics	Application covered	ML Techniques
[136] 2017	Review of UAV networks from the CPS perspective	Resource allocation, packet loss reliability, energy efficiency	Communication, control, computation	Reinforcement learning
[134] 2018	Survey of computational intelligence algorithms in UAV path planning	Trajectory planning and optimizing trajectory	UAV control	Supervised learning, unsupervised learning
[135] 2019	Overview of DRL from a network and communication aspect	Resource allocation, packet loss reliability, energy efficiency	Path planning, control, feature extraction	Deep reinforcement learning
[129] 2019	A survey on the security challenges in UAV-assisted WSN	Interference management security	Communication	CNN, RNN DRL
[130] 2019	Outline on the usage of ML in UAV -assisted robotic applications	Connectivity, delay security	Control applications	Deep learning techniques
[137] 2019	Survey on the design challenges of multi-UAV for IoT applications	Resource allocation, packet loss reliability, energy efficiency	Path planning, control, feature extraction	Unsupervised learning, reinforcement learning
[127] 2019	Applications of AI deep reinforcement in UAV-based networks	Resource allocation, packet loss reliability, energy efficiency	Path planning, control feature extraction	unsupervised learning, reinforcement learning
[133] 2021	Survey on drone DRL techniques	Resource allocation, packet loss, reliability, energy efficiency	Communication, control, caching	Deep reinforcement learning techniques
[128] 2021	Usage of DRL in UAV assisted networks	Resource allocation, packet loss, reliability, energy efficiency	Communication, control, imaging	reinforcement, federated learning

Gaussian mixture modeling: Gaussian mixture modeling (GMM) is also a widely used method for clustering [150]. GMM is a probabilistic method, which distinguishes it from the deterministic counterpart K-means. As opposed to the rigid association policy in K-means, GMM computes clusters using Gaussian distributions. In this sense, each sample point is associated to a cluster with a probability. Just like K-means clustering, GMM was originally designed to be unsupervised learning but has been increasingly used as semi-supervised learning in the presence of small amounts of training data.

4.4 Reinforcement Learning (RL)

Under this learning setting, an intelligent entity, referred to as an "agent," learns an optimal or near-optimal policy that maximizes the "reward function". The reinforcement signal provided by the other users in the systems also accumulates from the immediate rewards. Over the timeline, the agent receives the current state and reward. Based on the respective reward and state, immediate action is chosen from the set of actions. Following this, the environment changes to a new state, and the reward associated with the transition is obtained. In different system states, actions are taken to maximize the cumulative reward.

Single-agent and Multi-agent Deep Reinforcement learning (DRL): DRL incorporates deep learning into RL, where the agent implements a deep neural network (DNN)

to approximate the Q-value for evaluating its action-value function, instead of looking up a Q-table (as done in RL). Employing a single agent, DRL is also known as singleagent DRL. It has the potential to assist the agent in making sequential decisions or actions based on unstructured input data sampled from a much larger state space, as compared to RL. Single-agent DRL includes a Deep Q Network (DQN) that can solve learning problems containing a large discrete state or action space [151]. It also includes a Deep Deterministic Policy Gradient (DDPG) algorithm that enables DRL to operate under continuous state and action spaces by taking an actor-critic architecture [152]. Other single-agent DRL algorithms include Proximal Policy Optimization (PPO) [153], [154], and variants of DQN and DDPG, such as double DQN [155] and Twin Delayed DDPG [156]. Recent advancements in cooperative multiagent reinforcement learning have demonstrated promising results in terms of final returns and sample efficiency. Notably, a recent study [157] showcases the effectiveness of PPO-based multi-agent algorithms on diverse multi-agent testbeds. These findings position PPO-based methods as one of the fundamental benchmarks in the field of cooperative multi-agent reinforcement learning.

Multi-agent DRL is an extension of single-agent DRL in support of multiple agents, where multiple agents train a DRL model collaboratively for fast action exploration. MADRL may face challenges in convergence due to the increasing number of agents and their mutual interactions. Some examples of multi-agent DRL are multi-agent DQN [158] and multi-agent DDPG [159].

4.5 Other ML Techniques

Apart from the conventional categorization of ML techniques, there are other ML algorithms and techniques such as spatially decentralized learning structure (e.g., federated learning [160], distributed learning [161]), temporally transferable learning mode (e.g., transfer learning [162], and meta learning [143]).

Distributed learning: In general, in a distributed ML technique, centralized data can be distributed among the worker devices (or nodes) for learning [161]. With distributed ML, a data-parallel approach can be used where different nodes use different sets of data. In contrast, in a model-parallel approach, the same set of data is used by different nodes to learn a global model. Distributed ML techniques aid in making informed decisions and analysis from large amounts of data [163].

Federated learning: Federated learning [160] is a decentralized dimension of ML where the algorithm is trained across servers holding local data samples or multiple decentralized edge devices. The training can eventually benefit from the dataset across multiple servers rather than a centralized local server. Federated learning models follow a three-step process; initially, a subset of the learned updates are aggregated, then this updated data is used to form a consensus change, and finally, it is updated into the shared model. This process is done in a loop to improve the learning for every processing time. Meta-learning can be devised by personalizing federated learning methods to edge users. Federated learning has been enabling IoT applications such as autonomous vehicles [164], [165], Industry 4.0 [166], and digital health [167].

Transfer learning: Transfer learning is a novel ML technique that uses the results obtained from one model and re-utilizes the solution for a different but related problem. Transfer learning can utilize both labeled and unlabeled data to train a model. Transfer learning can choose the developing model approach when a large amount of data is available to train the model for the initial result grab. On the other hand, it can also use the pretrained model, where already trained datasets can be reused to reach a solution for the problem. This method has been predominantly utilized for classification approaches due to its capability of utilizing already classified information, thus reducing the strain on processing, which is common in classic methods like CNN. In the context of ML-aided UAV applications, transfer learning methods have been used to learn the perception-action policies from a simulated environment and then use that knowledge to control an autonomous drone [162].

Transformer models: In recent years, there have been significant advancements in Generative Pre-trained Transformer (GPT) models [168], which excel at capturing contextual relationships in input data and generating text outputs. Models like ChatGPT [169] have gained popularity due to their ability to analyze inputs and generate text, enabling tasks such as translation, answering questions,

and even creating debrief reports or summarizing data for after-action purposes. These models can also generate realistic training data, enhancing their practicality [170].

Explainable AI (XAI): As the demands of applications grow, ML models are becoming increasingly complex. Consequently, there is a growing need for the explainability and interoperability of these AI models. XAI methods [171] offer insights into the decision-making and correlation processes of ML models, making them more transparent. Some well-known techniques for achieving interpretability of complex ML algorithms include attention mechanisms [172], saliency maps [173], and rule extraction algorithms [174]. These techniques contribute to enhancing the interpretability of complex ML algorithms.

Fewshot learning: In supervised learning, training with limited data poses a significant challenge. This scenario is frequently encountered in real-world applications where environmental states constantly change. Learning models, such as prototypical networks [175] and matching networks [176], generate embeddings to quantify the similarity between classes, facilitating the classification of new instances. These models exhibit the capability to adapt to new classes without extensive retraining on large datasets.

4.6 Applications of ML to UAV Systems

ML methods also have some advantages over the conventional optimization methods used in the trajectory planning and control of the UAV. Specifically, ML algorithms can handle complex and nonlinear relationships between input and output variables, which is difficult to handle with conventional optimization methods, e.g., linear programming and convex optimization. This ability allows ML algorithms to adapt the UAV trajectories based on the respective environmental conditions. ML-aided UAV systems can be trained on large datasets of real-world UAV flight data, enabling them to learn from experience and improve their accuracy over time. Moreover, using ML allows for online execution in highly dynamic environments and applications. By contrast, conventional optimization methods rely on mathematical models that may not capture the full complexity of the system. Conventional optimization methods may also be computationally intractable for large-scale problems and extremely sensitive to small changes in input parameters.

Traditionally, ML has been used in several application domains, such as speech recognition, autonomous vehicles, image classification, and wireless communications. ML enables IoT communications, where many devices can autonomously decide to activate and transmit simultaneously by learning the activities on the air interface. Over the past decade, several ML algorithms have been widely used to meet the challenges and demands that an IoT system can impose. Data-driven ML algorithms can make appropriate sequential decisions, adapting to changing environments. In a UAV-aided communications scenario, ML can easily monitor and learn the changes in radio fading channels, traffic patterns, user context, and device positions and take appropriate decisions to provide QoS for communications.

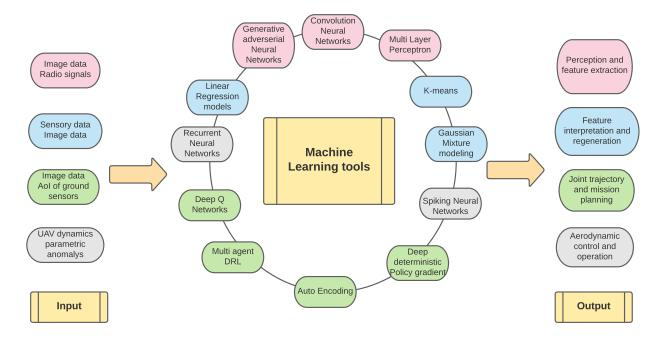


Fig. 6: Different ML techniques surveyed in this paper and their suitable application domains.

Trajectory Planning and Mission Scheduling: This is a common practice in UAV-assisted applications to decrease communication latency by following the data buffer occupancy at the UAV to pre-select way-points and alleviate data traffic congestion [75]. Trajectory planning becomes vital for extending the cruise time by deploying strategic charging points to satisfy the UAV's energy supply needs. It is found that trajectories and the communication schedules of the UAV have a direct impact on the network throughput of the users on the ground. There are algorithms [143] to relax the restriction of the UAV's trajectory in regards to energy efficiency, including the starting point, destination, maximum and minimum speeds, and the maximum acceleration and deceleration of a UAV. The broadly adopted goal of trajectory planning is to allow UAVs to dynamically change their heading and speed and adjust their displacement or distance to deliver data traffic to devices on the ground effectively.

Taking the above-mentioned UAV trajectory planning as an example, conventional optimization methods, such as waypoint optimization in [75], can indeed be used in a static scenario where the destination, waypoints, and obstacles are known *a-priori*. However, the conventional optimization methods are, in general, unsuitable for online implementation. For example, in [177], the authors formulate the UAV trajectory planning problem following an optimal control framework, to minimize the flight time subject to waypoint constraints, the UAV dynamics and the physical limitations of the motors. Considering that the UAV dynamics model is highly nonlinear with state variables tightly coupled, and the waypoint passing time is unknown, the formulated problem is non-convex and difficult to solve in real-time. For this reason, the authors solve the problem offline. In

contrast, ML methods can train a trajectory planner or controller with a large number of samples offline. Once a satisfactory model is obtained, it can be used online. ML methods can also learn and continuously improve online based on their experience, e.g., using DRL. This is one of the main motivations for using ML in UAV-aided scenarios.

Backhaul refers to the communication links between the base stations and the core network. Fronthaul, on the other hand, connects the base stations to the remote radio units. Caching is used in radio access networks to reduce communication latency. As aerial base stations, UAVs enhance the performance of cache-enabled networks by exploiting the backhaul and fronthaul links efficiently using ML-based prediction techniques. For instance, the work in [58] uses user-centric information, such as the statistical distribution of requests for contents and the historical patterns of users' mobility, for UAV deployment and smart caching. Individual user behaviors are classified into distinctive patterns by developing a conceptor-based echo-state network (ESN) method, a class of RNN, on a cloud platform. Effective smart caching policies are created for the UAVs by improving the overall prediction accuracy through ML-based techniques.

The availability of computational resources is always a hindrance to UAV communication as it lacks adequate processing power. Researchers have used point cloud processing and trajectory planning to navigate through unknown environments. Due to the nature of the unfamiliar environment, computations can be expensive and will deplete UAV batteries. The authors of [178] propose an autonomous navigation system that uses the cloud. In their proposed system, the UAV transmits the point cloud using a cellular network to a cloud that plans the trajectories. The UAV velocity and trajectory are optimized online through learning techniques to handle communication more precisely.

Aerodynamic Control and Operation of UAV: With

the lack of a consistent energy supply, UAVs have a time constraint for their operation. ML frameworks [60], [61] have been used in optimizing the UAV's flight path, as well as the schedule of signaling to update the UAV with the states of the ground nodes. Using efficient control, the weighted sum AoI can be effectively minimized. Methods like these enable a decent trade-off between QoS metrics such as energy efficiency and reliability in UAV-assisted caching and edge computing domains. When several UAVs with different trajectories fly over the geographical area and have a stable connection with the sensors on the ground, there is a need for the fairness of the computing load at the UAVs and to reduce the overall energy consumption. ML techniques [179], [180] that model the UAVs' trajectories help optimize the offloading decisions and, therefore, meet the QoS requirements such as energy efficiency.

UAV Perception and Feature Extraction: Feature extraction is one of the fundamental topics of computer vision. With the advent of UAV-based IoT applications, imagery feature extraction has become one of its core concepts. UAVs can be equipped with many visual sensors, such as cameras, hyperspectral cameras, Lidar, and radar to measure the environment [181]. The captured data provides machine perception and environmental information, which can help the UAVs to model the environment for their design and optimization of the mission execution, routing, and collision avoidance [45].

UAV Feature Interpretation and Regeneration: Interpretation is the action of understanding the extracted features and predicting possible outcomes. Feature interpretation has been widely used for processing sensory data and taking specific actions such as adjustment of a flight route. Interpretation of features can help in environmental modeling and even optimizing trajectory planning. One of the examples that a UAV interprets and regenerates its surrounding environment is the recent simultaneous localization and mapping (SLAM) techniques, where discrete cloud points indicating reflections of obstacles and objects can be regenerated to be continuous and differentiable surfaces, e.g., by using Gaussian mixture model (GMM), to facilitate trajectory planning.

In Table 5, we provide a brief summary of popular ML tools and their applications to the four important modules of UAV operations and communications, i.e., trajectory and mission planning (see Section 5), aerodynamic control and operation (see Section 6), UAV perception and feature extraction (see Section 7), and feature interpretation and regeneration (see Section 8). More details are provided in the following sections.

5 ML FOR UAV TRAJECTORY PLANNING AND MISSION SCHEDULING

In recent years, ML techniques have been used to perfect the control of flight patterns to improve service quality. Trajectories are planned so that data is collected from the nodes maintaining the freshness of data. Supervised learning is utilized to minimize training errors for efficient trajectory planning. The prediction and classification capabilities of

RL strategies, such as Deep Q-Network (DQN) and Deep Deterministic Policy Gradient (DDPG), can be exploited in different environments (e.g., environments with discrete and continuous action spaces). RL has been widely applied for trajectory planning and task scheduling of UAVs.

5.1 Supervised Learning-Based UAV Communications

The prediction of a UAV's trajectory is studied when UAVs are used to provide communication services in a smart city, e.g., in [200]. The accurate position information of the UAV is crucial in this application because it has a strong impact on the beamforming performed by the associated base station. The authors of [200] present an RNN-based arrival angle predictor for position prediction with a series of data processing procedures. Simulation results justify that the developed approach is able to learn and train the angle data and apply it to high-speed moving UAVs. .

In [206], a UAV serves as a mobile aerial anchor node, which measures the received signal strengths from the ground sensors and locates the ground sensors. Compared to deploying terrestrial anchors, better localization accuracy is expected since LOS prevails between the ground sensors and UAVs. As shown in Fig. 7, an MLP model is created to estimate the locations of the sensors, which takes the RSSs as the input. The training of the MLP model is done by using backpropagation. The training data includes the positions of nodes randomly deployed in the given sensor field. By effectively capturing the non-linearity of the lognormal shadow fading, the nonlinear activation functions of the MLP model can improve the localization accuracy by up to 35% over non-learning techniques. This technique is later extended by using radial basis functions in [228].

5.2 Unsupervised Learning for Trajectory Planning or Communications

Unsupervised learning techniques, such as autoencoder, GAN, and GMM, have been applied to assist UAVs with trajectory planning or communication deployment. When analyzing a series of aerial images at various time points, there can be several issues, such as variations in camera pose, shadow, and illumination. Most of these issues are attributed to either noise or inadequate acquisition procedures. The authors of [182] use an autoencoder to cluster the features of the UAV images in accordance with the reciprocal similarity. The features with more changes can be distinctively classified through the training of the network encoder. The authors also confirm that an autoencoder can reduce the required training images.

Autoencoders can also be used in trajectory planning by generating the waypoints and suppressing such unintended flight records [183]. To do so, a three-step process is developed. First, the historical UAV's trajectories are utilized to generate a number of potential waypoints. Second, the images are generated based on the historical UAV's trajectories. Finally, those generated waypoints are determined as positions according to the repeating pixels of the images. By training the historical UAV's trajectories, the autoencoder accumulates and reconstructs the images. Moreover, the generated waypoints with the autoencoder

TABLE 5: ML-assisted UAV operations and applications, where every " \checkmark " represents five research publications in a domain to show the popularity of different ML tools in specific applications. Featuring research works are provided in the table.

ML Techniques & Remarks	Trajectory & Mission Planning	Aerodynamic Control & Operation	Perception & Feature Extraction	Feature Interpretation & Regeneration
Autoencoders Autoencoders can reconstruct images and videos by training making them apt for prediction and control applications	√√ e.g., [182], [183], [184] [185]			
Deep Q-Network (DQN) The action space of DQN has to be discrete hence it is primarily used in offline control applications	√√√ e.g., [186], [187], [188], [189], [190]			
Deep Deterministic Policy Gradient (DDPG) The action space of DDPG is continuous hence it is majorly used in online control applications	√√√ e.g., [83], [191], [152], [192], [193], [194]			
Convolution Neural Network (CNN) With its strong support of feature extraction functionalities CNN is extensively used in image classification based applications		√ e.g., [68], [195]	√√√ e.g., [196], [197] [196], [198], [199]	
Recurrent Neural Network (RNN) The sequential problem solving structure of RNN makes it more suitable for control-oriented applications	√ e.g., [200], [201]	√√ e.g., [129], [202], [203]	√ e.g., [204]	
Multi-Layer Perceptron (MLP) The adaptability of MLP networks to be trained online and offline makes them suitable for control-oriented applications		√ e.g., [205], [206]	√ e.g., [207], [208] [209], [210]	
Spiking Neural Network (SNN) The SNN can process spatio-temporal data making them apt for control and classification applications		√√ e.g., [211], [212] [213], [214]		
Generative Adversarial Network (GAN) GAN discovers and learns regularities or patterns in input data making them apt for image and communication -based applications			√√ e.g., [215], [216] [217]	
K-means K-means clustering can cluster data efficiently making them apt for classification and decision based applications				√√ e.g., [218], [219] [220]
Linear Regression (LR) LR models obtains optimal values of intercept and coefficients making them suitable for classification applications				√√ e.g., [221], [222] [223]
Gaussian Mixture Model (GMM) GMM models 2D complex, static obstacles, making them apt trajectory planning and control applications	√ e.g., [224], [76]			√√√ e.g., [224], [225] [226], [227]

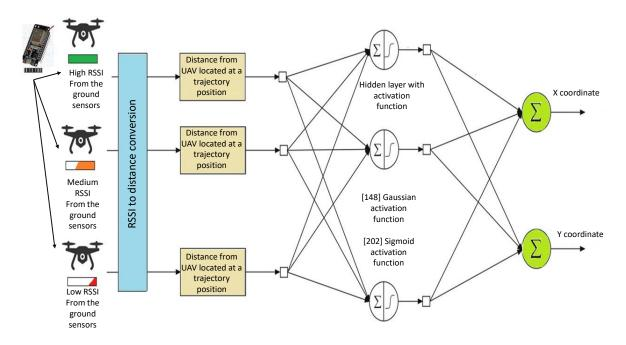


Fig. 7: The MLP for UAV-based localization of a WSN node using the Gaussian activation function [206] and the RBF model using the Sigmoid activation function [228].

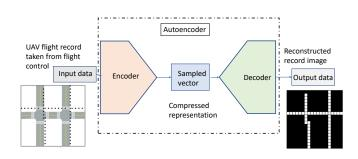


Fig. 8: Autoencoder used in trajectory planning by reconstructing the recorded images from flight control [183].

are reduced by 84.21% compared to those with the K-means, thereby improving the energy efficiency of the UAVs.

Autoencoders have also been used in movement prediction in dynamic environments [185]. The autoencoder network is composed of a state and action-oriented decoder network, which is used to reconstruct the conditioned video according to the agent's actions. These predicted future frames could be used in trajectory planning in unknown terrain. The attitude of the flying UAV is commonly calculated by a data fusion algorithm combined with the data readings from the gyroscope, accelerometer and magnetometer, and adaptive Kalman filter. Attitude control is a control-based problem that ensures the smooth flight of a UAV. The authors of [184] use deep autoencoders to fuse the features from the aforementioned sensors and define an optimal attitude estimation. In contrast to the classic

autoencoders with a single hidden layer, deep autoencoders will have multiple hidden layers depending on the neural network configuration. A deep autoencoder comprises of two symmetrical deep-belief networks that initially have four to five layers representing the encoding half of the net, and immediate hidden layers having the decoding half. These layers are based on restricted Boltzmann machines. Every hidden layer represents some form of fundamental features that are used in constructing the next layer of features.

5.3 Semi-Supervised Learning for UAV Trajectory Optimization

A generative adversarial LSTM (GA-LSTM) network is developed to optimize the resource allocation in UAV-assisted machine-to-machine wireless communications in [229]. The network joins the complementary strengths of GAN and LSTM for distributed optimization of the transmit power and mode, frequency channel, and the selection and trajectory of UAVs in a multi-agent environment with partial observability. LSTM is particularly selected to track and forecast the movement of the UAVs and facilitate reward evaluation under a partially observable situation. It is numerically demonstrated that GA-LSTM outperforms a direct use of LSTM or DQN in the sum rate.

The authors of [85] consider a cellular network, where there are multiple UAV-based aerial BSs, ground BSs, and many ground terminals served by the UAVs and BSs. Using a weighted expectation-maximization algorithm, a GMM models the spatial distribution of radio traffic to assist with the deployment of BSs, including UAV-BSs. Traffic congestion is predicted accordingly, and the optimal placement of the UAVs is derived to minimize the energy consumption

of the UAVs on communication and relocation in case of traffic distribution changes. Simulations show that the use of GMM helps save the energy of the UAVs by 20% and 80% on communication and relocation, respectively, compared to a few heuristic-based alternatives.

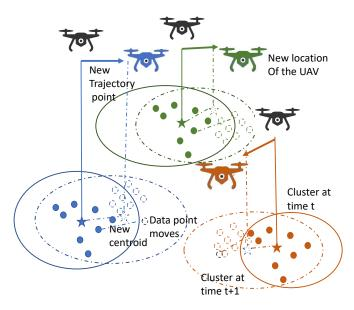


Fig. 9: K-means clustering-enabled multi-UAV surveillance systems, where the UAVs are driven towards the updated centroids [230].

K-means clustering has been used in planning paths for multi-UAV systems. It helps in identifying which features were most important in determining the clustering. By identifying the most important features, we can gain insights into which aspects of the data are most important for distinguishing between different groups or categories, which can then be used in defining the trajectory of a UAV.

A well-studied problem is using a fleet of UAVs to conduct multiple tasks in a particular area [219], [231]. With the given locations of the tasks, K-means is used to cluster the tasks into several subsets first. Within each subset, existing optimization methods, including but not limited to the simulated annealing (SA) algorithm [231] and the genetic algorithm (GA) [219], can then be applied to plan each UAV's flight route. K-means clustering has also been used to navigate UAVs' movement for coverage control. The authors of [232] consider using a multi-UAV system to provide cellular services to users in an area of interest. To achieve a good enough quality of service, the problem of optimally deploying UAVs is investigated. The developed method interactively groups the users given their locations and UAVs and then drives the UAVs towards the corresponding centroids. The algorithm is proved to achieve local optimum. A similar idea has also been used for aerial surveillance by multi-UAV systems [220], [230].

5.4 Reinforcement Learning for Joint Trajectory Planning and Mission Scheduling

DRL provides a novel solution for UAV trajectory planning in a dynamic environment. Given partially observable network states in UAV-assisted communications and networking, reinforcement learning, e.g., Q-learning, can optimize UAVs' actions.

5.4.1 Deep Q-Network With Trajectory Discretization

Due to curse-of-dimensionality, Q-learning is unable to be applied in learning problems that contain a large state or action space [151]. To circumvent the dimensionality issue of the learning problems, DQN is investigated to leverage neural networks to train the actions with an extended state and action spaces.

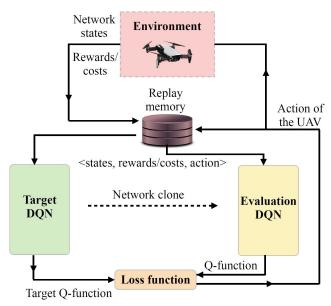


Fig. 10: Schematic illustration of the DQN model for trajectory and mission planning. The DQN model is designed to be trained onboard at the UAV to deliver the optimal policy of trajectory planning and radio resource allocation.

Age of Information: DQN can be used to improve the energy efficiency of the trajectory planning while ensuring the data freshness, i.e., age-of-information (AoI), of ground nodes [186]. In [233], a neural combinatorial-based DRL algorithm using DQN is studied to obtain the optimal policy of trajectory planning and transmission scheduling to minimize AoI at the UAV. Since a large-scale network can result in an extremely high state space dimension, DQN requires a large replay memory. The authors of [233] developed autoencoders with LSTM to capture spatio-temporal interdependencies between updated locations of the UAV and time instants. To enable efficient training in the large-scale network, the LSTM-based autoencoders extract features of the state space, which converts the states to a fixed-size vector.

DQN [186], [187], [188] can also be used to optimize the trajectory of the UAV and the bandwidth allocation of ground nodes, to maximize network throughput or minimize energy consumption. Wang *et al.* [187] studied latency-prioritized trajectory planning in a time-sensitive UAV-enabled IoT network. DQN was adopted to optimize the cruise control of the UAV to improve the QoS. In [234], DQN-based trajectory planning considers the location of the UAV, the activation-sleep state of ground nodes, and the amount of transmitted data as network states. The

DQN determines the heading direction of the UAV and the bandwidth allocation to maximize the data collection rate.

Packet loss: Li *et al.* [235] investigated onboard DQNs at the UAV to minimize buffer overflow and transmission failure of ground nodes. The DQN optimally controls the velocity of the UAV and communication schedule while learning the battery energy level, queue backlogs, and channel conditions of the ground nodes. In [189] and [188], the trajectory planning and communication schedule are jointly optimized to reduce data loss. The DQN is extended to optimize the discrete waypoints along the trajectory and select nodes for transmission.

Coverage: In [236], the DQN is applied to control the UAVs' flight to ensure wireless connectivity and adequate coverage of a ground network. The DQN learns the network topology changes, and the UAV's trajectory is determined to guarantee the network throughput and link condition. DQN can also be trained at the UAVs to design their trajectories to cover the ground nodes fully [237]. The DQN learns the UAVs' coverage fairness and locations to minimize the UAVs' energy consumption while maintaining network connectivity.

Energy efficiency: Since the ground nodes have limited battery energy, the flight trajectory is planned to maximize the uplink throughput during the flying time [190]. A DQN is studied with safe cruising policies to collect ground data while avoiding obstacles. A duelling DQN model is adopted to optimize the flight trajectory [238], where the data packet is prioritized based on transmission latency constraints. The DQN is studied to learn the channel state and the priority of the data packet for minimizing the energy consumption of the ground nodes. UAVs can also be used for secure video streaming of ground nodes. A DQN [239] is developed with safety policies to maximize the UAVs' energy utilization while ensuring video quality.

UAV-assisted MEC: Energy efficiency and security in UAV-enabled MEC networks have attracted attention. Ground nodes can offload their computational tasks to edge devices to reduce the computation burden. The task offloading optimization is studied in [240] under attacks from the UAV eavesdropper. The network cost is formulated as a combined function of latency, energy, and price. A DQN-based resource allocation algorithm is studied to learn task offloading decisions to reduce costs while ensuring communication security.

Double DQN is a variant of DQN, which can suppress the approximation errors in Q-learning and avoid overestimated rewards and the biased estimation of network state dynamics. As a result, double DQN can stabilize the learning process with fast convergence. In [241], cacheenabled UAVs are employed with MEC to assist in content placement of the ground nodes. Given the limited battery power of the UAV, a double DQN model is developed for the UAV to maximize the network throughput. Since DQN may overestimate the action-value function, double DON is utilized in [242] to maximize the long-term network throughput of MEC considering the energy consumption of the UAV. UAVs can also be used to provide vehicular content caching in MEC-enabled autonomous driving [243]. In this model, the UAV learns various vehicular content and available caching space to enhance the content response

performance.

Others: In [244], UAV-assisted wireless power transfer (WPT) is studied with the DQN to design the flight trajectories and improve the energy harvesting efficiency. The WPT in [244] can estimate the UAV's location, where Naive Bayes algorithms are used to train the flight data. The WPT efficiency can be enhanced by predicting the movement of the UAV. Li et al. [79], [80] develop a DQN and a double DQN to optimally choose the ground node for data collection and WPT, as well as the optimal modulation of the selected ground nodes. In [245], the DQN-based trajectory planning is further studied for UAVs, where the DQN determines the optimal position of the UAV to minimize buffer overflow of the ground nodes with sufficient harvested energy. In [246], a UAV-based network is developed based on Long-Term Evolution (LTE) sidelink physical channels. Q-learning is applied to schedule the UAV's transmissions and modulation allocation of the UAV.

Despite the fact that DQN can address many highdimensional learning problems in UAV-assisted communications and networking, the action space of a DQN has to be discrete. In contrast, the action space is continuous for some online control problems of interest, especially the cruise control of the UAV.

5.4.2 Online Trajectory Planning With Deep Deterministic Policy Gradient

DDPG integrates the value iteration and the policy iteration, which enables DRL with continuous state and action spaces [191]. The primary difference between DDPG and DQN is that the DQN predicts the Q values for each stateaction pair. DDPG utilizes a critic network to determine the Q value, and at the same time, it utilizes an actor-network to obtain the action [247].

Cruise control: DDPG can be investigated to learn cruise control, e.g., headings and velocities of the UAV, to minimize network cost in continuous state and action spaces [83], [152]. DDPG can conduct experience replay at the UAV to save the learning experience, stabilizing its training. In [248], DDPG addresses the UAV autonomous landing on a moving platform, where the UAV learns the relative position to the ground platform and velocity difference. Moreover, a DDPG model is presented in [249] to control the heading and velocity of the UAV under air combat situations. DDPG can continuously learn the air combat cruising policy by considering attacking zones and combat assessments while improving the manoeuvre decision. The authors of [77] present a DDPG model, which trains the navigation of the UAV to bypass obstacles in urban areas. Their DDPG-based trajectory planning maximizes the navigation reward to balance obstacle avoidance, the flight time to the destination, and the battery level of the UAV. DDPG can also be used to design the UAV's 3D movement to reduce energy consumption and enhance the throughput fairness of the ground nodes since a battery-powered UAV has limited flight time [250]. Additionally, DDPG has been used to plan fixed-wing UAVs' trajectories in the presence of jamming attacks [251] or provide radio surveillance capabilities with the assistance of reconfigurable intelligent surfaces (RIS) [252], [253].

Age of Information: In [192], the trajectories of UAVs are designed to collect vehicular data while ensuring a min-

imized AoI to keep the information fresh. DDPG is used to learn time-varying traffic and road conditions, e.g., the number of ground vehicles, the instantaneous position of ground vehicles, and the AoI of ground vehicles. Based on the learning outcome of the DDPG, the AoI can be minimized by conducting the designed trajectories and scheduling policy. Sun $et\ al.\ [254]$ studied a twin delayed DDPG (TD3) model to minimize the AoI and energy consumption of the UAV-assisted IoT network. Their TD3 model learns the AoI of all the ground IoT nodes and locations of neighbouring UAVs while controlling the speed and trajectory of the UAV, as well as the bandwidth allocation.

A multi-agent DRL based on DDPG is studied to minimize AoI by learning flight trajectories [61], [255], where each UAV decides in real-time to transmit data packets to a base station via cellular links or to neighbouring ground nodes. To minimize the AoI, the authors ofof [256] present a policy-based DRL algorithm to determine the flight altitude and the data transmission schedule of the ground nodes.

UAV-assisted MEC: UAVs can be employed to cache popular contents to release the pressure on wireless backhaul links while reducing content delivery delay [193]. Since trajectory planning and resource allocation result in a large action space, the authors develop DDPG to optimize UAV's caching placement, schedule content delivery and specify the transmit power of the ground nodes. Given the predetermined flight trajectories, DDPG is used to optimize spectrum and computing resources in UAV-assisted MEC vehicular networks [194]. The DDPG-based resource management is studied to enhance the number of offloaded tasks at the UAV while satisfying the required delay and QoS.

Others: A DRL-based trajectory control framework is studied to improve UAVs' coverage and resource allocation fairness while reducing energy consumption [257]. The critic neural network of the UAV is trained by environment state information, while the actor neural network applies observations at the UAV to determine its actions.

In [258], the allocation of UAVs to ground nodes is modelled as a potential game, where DDPG is used to optimize the trajectory of the UAVs for energy efficiency and obstacle avoidance. In [259], DRL and long shortterm memory (LSTM) are integrated to derive the optimal strategy for individual UAVs in a formation flight to access the shared communication spectrum and achieve dynamic time slot allocation. The performance of the approach is gauged in terms of convergence speed and throughput. In [260], DRL, or more specifically, a duelling double DQN, is applied to optimize the trajectory of a UAV subject to the initial energy, flight duration, initial and final positions of the UAV, so that the UAV experiences the least outage (i.e., being disconnected from the cellular networks) during the flight. The duelling double DQN is also applied to the simultaneous navigation and radio mapping of a UAV [261].

5.4.3 Multi-agent DRL for Multi-UAV Cooperation

Multi-agent DQN is developed with multiple UAVs in [151], where the network state contains battery and data queue statuses of the ground nodes, as well as the waypoints of all the UAVs. The multi-agent DQN schedules the ground nodes' transmission while learning the data and energy arrivals. The authors of [78] extend their multi-agent DQN

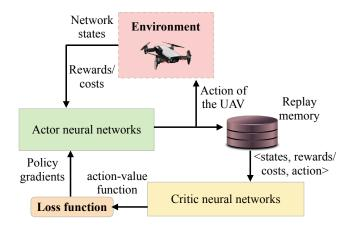


Fig. 11: An illustration of the DDPG architecture, where the actor and critic networks with an experience replay are designed to obtain the actions of the UAV.

in [151] to adjust the velocities of the UAV at waypoints while selecting the ground nodes for data transmissions. The authors of [262] investigate the trajectory optimization of UAVs with the communication scheduling of cellular networks. Due to the high complexity of the optimization, a multi-agent DQN is developed to optimize the UAVs' trajectories. The UAVs schedule the data transmission of the ground nodes of cellular towers according to the locations of the UAVs and the ground nodes. The authors of [263] focus on a non-cooperative game with periodic beaconing at the UAV to reduce network energy consumption. A multiagent DRL algorithm is studied to determine the beaconing equilibrium durations without observing the other UAVs' transmission schedules. In [264] and [265], UAV jammers are deployed to improve channel secure capacity between ground nodes and legitimate UAVs. A multi-agent DDPG model is exploited to train the trajectory and jamming power of the UAV jammers and transmit power of the legitimate UAV.

Wang et al. [179] present a multi-agent DDPG model to optimize the fairness of resource allocation in multi-UAV-enabled MEC, where the UAVs' trajectories and offloading decisions are trained to improve the energy efficiency of the MEC devices. The authors of [266] present a multi-agent DDPG-based resource allocation framework for MEC-based vehicular networks with UAVs. The MEC server is regarded as an agent, which trains the scheduling of the UAVs and the ground vehicles and performs resource allocation for vehicular computation. Using a federated learning framework [44], the multi-agent DDPG-based resource management aims to enhance the number of offloaded tasks from the ground vehicles to the UAVs.

5.5 Lessons Learned

Both DQN and DDPG have been utilized to support multiagent DRL for online learning with experience replay in multi-UAV networks or UAV swarms. Using a DQN allows a UAV to learn to navigate by estimating the expected future reward for each action in a given state, using experience replay and target networks to stabilize the learning process [267]. DDPG can learn to optimize the UAV's policy to

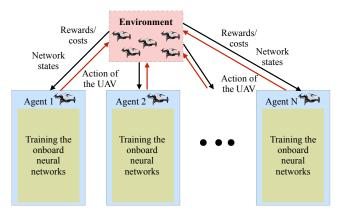


Fig. 12: A structure of multi-agent DRL. Each agent, i.e., a UAV, trains an onboard neural network to deliver the optimal joint actions.

achieve its task goal by mapping the current state to a continuous action like trajectory planning, using an actor-critic architecture, target networks, and experience replay to stabilize the learning process. DQN is suitable for discrete action spaces with sparse or delayed rewards (e.g., clustering of UAVs) [268]. At the same time, DDPG is suitable for continuous action spaces with smooth and continuous rewards (e.g., UAV trajectory planning) [269].

Methods, such as autoencoding, have also been used for feature extraction. The compressed representation of the input data extracted by the encoder can be used as a feature vector for downstream tasks, such as object detection or recognition, and terrain mapping, that eventually helps in trajectory planning [270], [271]. These supervised learning methods can be efficient, particularly for tasks such as obstacle avoidance, target tracking, or search and rescue operations. On the other hand, unsupervised learning techniques, such as GAN, can be used in trajectory planning for tasks such as clustering and anomaly detection [272]. In particular, clustering can be used to identify patterns or clusters in the data, such as areas with similar wind patterns or terrain features. Anomaly detection includes the ability to identify unexpected obstacles or hazards in the environment that can be catastrophic to a UAV cruise. In general, unsupervised learning can adapt to changing environments or situations by identifying new patterns or anomalies in the data, making it suitable for on-the-go trajectory planning.

6 ML FOR AERODYNAMIC CONTROL AND OPERA-TION OF UAV

ML has played a pivotal role in predicting the outcomes and making appropriate decisions for UAVs based on different system parameters. Supervised learning techniques, such as CNN, RNN and MLP, have been utilized to facilitate pathfinding and control of motion based on image and video input feeds. Novel learning techniques, such as spiking neural networks (SNN), have the capability to make control decisions based on event-based input feeds.

6.1 Supervised Learning-Based UAV Operations

Supervised learning strategies, such as CNN and MLP, are predominantly used for image feature extraction and have the capability to train a machine based on video feeds. Recurrent neural networks (RNN) possess a sequential solving structure, making them highly suitable for control decisions of the UAV.

6.1.1 Convolution Neural Network for Navigation

CNN can be used to develop autonomous navigation on the UAV. In [68], the UAV is equipped with a front-facing camera, where a CNN is trained using input images to control the steering or heading angles of the flight. To control the motion of the UAV, CNN has also been used for pathfinding, control, and manoeuvring in an adaptive manner [195]. The CNN in the aforementioned work uses the video feed from the front camera of the UAV and processes it through a deep neural network model to choose the next waypoints.

A CNN model is studied in [69], where the situation data, manoeuvring decision variables, and evaluation indices are used to learn intelligent manoeuvring decisions.

With optimal UAV caching, a CNN-based deep supervised learning architecture is studied to make fast online flight control decisions. In [273], system parameters, such as network density and content request distribution with spatio-temporal dimensions, are labeled as images and used to train a CNN. A clustering-based two-layered algorithm is developed to provide online decisions based on the CNN model.

6.1.2 Dynamics Tracking Recurrent Neural Network

In general, it is challenging to precisely control UAVs on the fly. The underlying reason is that getting an accurate mathematical model of UAVs is non-trivial since the fidelity is highly affected by various factors, including but not limited to unmodeled dynamics, parametric uncertainties, and disturbances [274]. RNN, a powerful data-driven method, has been used to model and control UAVs. An RNN is an ML technique that uses sequential data feeding [129]. An RNN addresses a time-driven problem of sequential input data [202]. The sequential problem-solving structure of RNN makes it more suitable for classification prediction problems. The input of an RNN consists of the current input (fresh data) and the previous data. A directed graph is formed based on node connections along a temporal sequence. The RNN has an internal memory that stores the computation information from the previous samples to make future decisions. Long short-term memory (LSTM) is an important member of RNNs with feedback connections designed to eradicate RNNs' vanishing gradient problem. It can process both single data points and sequences of data. As they can process several data sequences, LSTM can make predictions based on time series data despite any dire time lags [203].

Modeling the motion and dynamics of UAVs is critical in the control of UAVs. Emerging publications have reported RNN-based modelling methods. The paper [275] proposes a hybrid framework consisting of non-recurrent networks and recurrent networks to model the dynamics of a helicopter UAV; see Fig. 13. Two sub-systems, each of which consists of a non-recurrent network (block A in Fig. 13) and a recurrent network (block B in Fig. 13), are connected in cascade to model the attitude (including roll, pitch and yaw angles) and the position of the UAV, respectively. The Elman

contextual neurons are used in the recurrent network, and the MLP or the radial basis network is used in the non-recurrent network. In the figure, the external inputs are represented by the vector $[X_1,\cdots,X_n]$. These inputs generate contextual neurons. The outputs are represented by vector $[Y_1,\cdots,Y_m]$, which also generates contextual neurons. The contextual neurons define previous states to be memorized. These states will be constantly fed onto the recurrent neural networks. The knowledge from the memorized states aids in the decisions regarding the modelling of the UAV dynamics.

Results show that MLP performs well in level flights, while the radial basis network performs well in take-off and landing. This leads to the method's main disadvantage, i.e., the need to have separate neural networks for different flight stages. The authors of [276] propose a modular deep RNN framework to model the altitude dynamics of a quadrotor UAV. It shows that the capability of learning and modeling the high-order dynamics and non-linearity can be significantly improved by introducing feed-forward interlayer connections in a multi-layer RNN, as these connections alleviate the vanishing/exploding gradient problem [277]. Then, standard gradient descent-based training methods, such as the Levenberg-Marquardt (LM) algorithm, can be used for training the model.

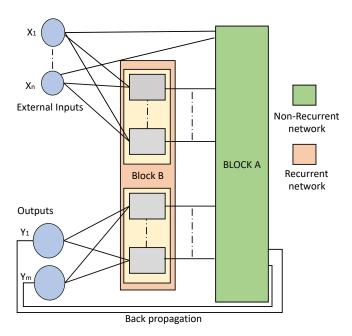


Fig. 13: A hybrid framework consisting of non-recurrent networks (Block A) from which the output is fed through backpropagation to the recurrent networks (Block B) to model the dynamics of a UAV-like pitch, yaw, and roll [275].

RNN has also attracted increasing attention for the control of UAVs. The authors of [278] propose a recurrent wavelet neural network (RWNN), comprising an input layer, a wavelet layer, a product layer, and an output layer, to mimic an ideal controller for trajectory tracking of a fixed-wing UAV. For online parameter training, a gradient descent method minimizing the sliding condition is chosen. Computer simulations were presented to demonstrate that favourable tracking performance can be achieved even with control effort deterioration and crosswind disturbance. The main

limitation is that this study only tested the method on a linear motion model. The authors of [279] propose a double loop RNN structure for adaptive sliding mode control. Since this structure has two feedback loops, both the output signal and the interior information can be stored, making it capable of estimating unknown dynamics better.

The authors of [280] discuss the application of an echo state network (ESN), a class of RNN, to control a fixed-wing UAV. The ESN has been utilized in offline and online training. While offline training achieves the inversion needed for feedback linearization, online training reduces the inversion error due to modelling deficiencies. With the data collected from the FlightGear model, the authors show that the trained networks can significantly improve the openloop and closed-loop responses in terms of roll rate and bank angle. As an extension, the controller's performance was evaluated in terms of pitch and yaw angles.

Similar work was presented in [201], where the authors use the stochastic gradient descent (SGD) method for online learning. The authors of [281] study the control of a rotarywing UAV with a forward-looking camera for safe flight in a cluttered indoor environment. The RNN is used to train an LSTM network for controlling the UAV. A window-wise truncated backpropagation through time (WW-TBPTT) sampling method is developed to address the highly correlated visual data. It shows that only retraining the fully connected layers achieves competitive performance with end-to-end training. The main benefit is the reduction of the amount of training data and training time. Since the study is done in a simulator, real-world experiments can be considered for further validation.

The authors of [81] study the usage of RNN for vertical take-off and landing (VTOL) of a UAV. The designed controller comprises an outer-loop position controller and an inner-loop attitude controller. An RNN is used in the outer loop to approximate a nonlinear solver since the latter suffers from high computational complexity. It is reported that the approximation errors of the proposed RNN are negligible. The RNN generates much smoother outputs than the nonlinear solver, and it is computationally efficient and can run in real-time (e.g., 50 Hz). The system robustness and trajectory tracking accuracy are verified in the presence of wind disturbance.

The authors of [282] apply an RNN to control a follower UAV in a tight formation flight. Regarding the pitch angle induced by the leader UAV as a seeking object, an annealing RNN is developed for extremum seeking to compute the minimum power demand of the wingman follower UAV. Computer-based simulations show that the developed approach solves the chatter problem observed in general algorithms for extremum seeking. The authors of [283] use RNN to process UAV images for collision avoidance. The images are firstly fused based on a deep CNN. Then, an RNN extracts image features for object tracking. These works are tested on experimentally collected datasets. Integrating the algorithms into hardware platforms to evaluate their effectiveness in practice is underway. In Table 6, we tabulate some of the variants of RNN and the applications they support.

TABLE 6: The enhancements of RNN and the applications that they support

Paper	Technique	Application
[275]	Hybrid RNN	Dynamics of a helicopter UAV
[276]	Deep RNN	Altitude dynamics of a quadrotor UAV
[277]	Multi-layer RNN	Alleviate the vanishing/ exploding gradient problem
[278]	RWNN	Mimicking an ideal controller for trajectory tracking
[279]	Double loop RNN	Adaptive sliding mode control
[280]	ESN	Control a fixed-wing UAV
[281]	RNN - LSTM	Control of a rotary-wing UAV with a forward-looking camera
[81]	Outer loop - RNN	Vertical take-off and landing (VTOL) UAV
[282]	Annealing RNN	Control of a follower UAV in the tight formation

6.1.3 Multilayer Perceptron for Aerodynamic Control

Multilayer Perceptron (MLP) can be applied to the onboard flight control and management of UAVs, e.g., [207], [208], [209], [284], and [285]. In [207], MLP is used to predict the remaining battery life of the UAV, where the lifetime prediction is formulated as a standard remaining useful life prognostic. The MLP is tested with a UAV prototype which is powered by four sets of 4.2 Volt lithium polymer batteries. The results show that the MLP-based flight control outperforms the linear models in terms of battery life prediction. MLP can also be used to implement adaptive proportionalintegrative-derivative (PID) controllers of the UAV, which provide continuously modulated control of the motions. The MLP configures the adaptive PID controllers, where one MLP per degree of freedom of the nonlinear dynamic control (e.g., motion and rotation). According to [208] and [284], training the MLP with PID controllers can be modeled as an estimation of a nonlinear PID controlling, and can be solved by the Kalman filter. Specifically, the weights of the MLP are the states that the Kalman filter estimates. The output is the measurement used by the Kalman filter. The weights of the MLP are optimized to minimize the prediction error of the Kalman filter.

Training the MLP with an extended Kalman filter [209] is studied to track the UAV's trajectories. An MLP-based PID controller adjusts its gain adaptively, thereby suppressing the steady-state error and oscillations pertaining to the integration operation of the PID controller. Experiments are carried out using a KUKA Youbot mobile manipulator [286] to show that the neural networks with the extended Kalman filters lead to faster learning and convergence than the training based on backpropagation.

The MLP is also used to implement a nonlinear adaptive controller for fixed-wing UAVs [285], where the networks can be trained online or offline. Synthetic data can be produced with an experimentally validated nonlinear flight dynamics model, e.g., FlightGear Flight Simulator [287], to

train the MLP for reducing modelling errors, noise and disturbance.

6.2 Unsupervised Learning-Based Approaches

Novel unsupervised learning techniques, such as spiking neural network (SNN), have energy-savvy and high processing capabilities, making them suitable for making faster and more energy-efficient on-the-air control decisions and the dominating approaches to unsupervised learning-based UAV control and operations.

Neuromorphic SNNs utilize temporal difference learning for predicting both the rewards and the temporal sequence prediction in a physical time domain. Typically, temporal difference learning can be achieved by analyzing the temporal distance between neighbouring events that can vary in a decay time constant. Neuromorphic SNNs replicate the functionalities of a central nervous system. The neuromorphic SNNs usually operate on orders of magnitude less power than traditional computing systems. This low-power capability is due to its event-driven and massively parallel nature of operation, where typically, only a small portion of the entire system is active at any given time while the other part is idle. This can aid in applications, such as edge computing, where there are strict energy constraints.

To leverage the ultra-low-power of neuromorphic processors (in the order of several milliWatts), a neuromorphic SNN model is studied for onboard deployment at the UAV to control the UAV's movements for obstacle avoidance [211], [212]. Differential evolution and Bayesian optimization are used to obtain the optimal SNN configuration. In [213], an SNN-based proportional integral derivative (PID) controller is integrated with motor control of the UAV for ultra-low power consumption and high processing rate. An SNN-based control architecture is developed, where each spiking neuron carries sensor measurements and control information and fires a spike when they reach thresholds or biases.

SNN is studied in [214] to control a hexacopter UAV in six degrees of freedom, i.e., yaw, roll, pitch, height, position, and angular velocity. The researchers in this work propose a recurrent spiking controller that solves nonlinear control problems in continuous domains using a topology evolution algorithm as the learning mechanism. Their results suggest that the SNNs have the ability to solve ongoing control problems by maintaining sufficient spike activities and decoding from weighted spike frequencies.

In [288], an unsupervised spike time-dependent plasticity approach is developed, where SNNs are asynchronously trained to detect UAVs on the images. A new system is designed, which uses the features of an event-based camera to identify UAVs. An SNN is trained by using an unsupervised method of Spike Time Dependent Plasticity (STDP). The system is shown to be asynchronous and low in both power and computational overhead.

Zhao *et al.* [289] study a decision-making model for UAV's flight control, where an SNN is used to simulate the function of brain zones. The SNN at the UAV determines the control actions to fly through a window or avoid obstacles according to their relative positions. The authors of [290] present lobula giant movement detectors to control the UAV

indoor navigation for obstacle avoidance. By partitioning the image of the onboard camera, the spiking neurons are added to detect and locate obstacles in a reconstructed map, which is fed to the navigation model of the UAV. As one of the SNN models, a liquid state machine can track the network states over time while analyzing the behavioural information of the data to predict the data feature distribution.

In [291] and [292], liquid state machines are developed for the resource allocation of cache-enabled UAVs. The liquid state machines can learn the data request distribution of the ground nodes and determine the data caching policies for the UAV.

6.3 Lessons Learned

Due to the capability to recurrently process data and constantly learn from the environment to make decisions, methods, such as RNN, rightly fit into the domain of controlling UAVs [293]. A supervised learning model, such as a CNN, can be trained on a labeled dataset with aerodynamic performance metrics, e.g., lift, drag, or energy consumption, to learn the mapping between the inputs and outputs [294]. Driven by data, the learning of the model can be done directly from the UAV's actual aerodynamic performance, as opposed to relying on theoretical models.

Novel techniques, such as SNN, bring the advantages of being energy efficient into UAV control. The usage of ML has extended into setting the waypoints of the UAV online and smart trajectory planning for applications like data collection and sensing [295], [296]. SNNs can be trained on the input data encoded as spikes, e.g., from spike-based cameras or sensors. This can reduce the data processing requirements and enable real-time control. SNNs can be implemented on energy-efficient neuromorphic hardware, thereby reducing the power consumption of the control system. SNNs can be used for real-time control, enabling faster and more responsive control of the UAV.

7 ML FOR UAV PERCEPTION AND FEATURE EX-TRACTION

Feature extraction is a form of dimensionality reduction. Feature extraction, pattern recognition, and image processing usually start from an actual set of measured data (e.g., taken through the camera, radar, or lidar of the UAV). It builds informative derived values (i.e., features, such as edges, shapes, and object recognition). This derived learning is non-redundant and facilitates subsequent learning to obtain better feature extraction [297]. UAVs can provide an eagle-eyed view of the region of interest compared to their counterparts, i.e., non-UAV imaging platforms. The mobility of UAVs can also provide the capability to cover a larger geographical area than their stationary counterparts [298]. On the other hand, the fast mobility of the UAVs requires feature extraction to respond fast and synthesize features three-dimensionally. This is important for follow-on UAV control and navigation that rely on the feature extracted. In what follows, we discuss important ML techniques used in UAV-assisted imaging.

7.1 Supervised Learning-Based UAV Perception and Feature Extraction

Supervised ML strategies, such as MLP, can process information through multiple layers and help perceive images captured by the UAV. Methods, such as CNN, can segment and connect the image layers and aid in feature extraction.

7.1.1 Multilayer Perceptron for Image Processing

UAVs have been increasingly utilized for precision agriculture, where MLP models demonstrate their applicability to the analysis of aerially captured images for crop disease and vegetation management [71], [72]. In [71], a UAV equipped with hyperspectral cameras takes hyperspectral images of a tomato field to diagnose spots resulting from fungus and bacteria. An MLP neural network is used as a classifier to analyze the hyperspectral images and detect and identify tomato diseases with an impressive accuracy of 99%. In [72], a quadcopter UAV equipped with a Raspberry Pi single-board computer with an onboard camera module is used for vegetation mapping of tomato crops. An MLP is used to segment the tomato crop images and has been demonstrated to provide better precision and recall performances than its alternative based on a support vector machine (SVM).

The capability of MLP on aerial image analysis has been applied to environmental management, e.g., weed eradication [74] and flood management [210]. In [74], a multispectral camera (green-red-near infrared) is installed on an eBee fixed-wing UAV to acquire high-resolution images. The UAV is remotely controlled and lifted to the altitude to acquire complete imaging coverage of the interesting field. An MLP with automatic relevance detection (MLP-ARD) is applied to detect a particular weed type, Silybum marianum, among other vegetation. A feed-forward MLP neural network with one hidden layer and one output unit is regulated by Bayesian regularization to avoid overfitting, trained based on spectral and textural input data, and classifies the weed. In [210], a densely connected CNN and an RNN are used to perform semantic analysis of the aerial images of flooded areas collected by UAVs in Houston, Texas. An MLP is used for each class at the output of the RNN. The CNN and the RNN are separately trained using Adam and Adagrad with learning rates of 0.00001 and 0.01 and batch sizes of 12 and 8, respectively. An accuracy of 96% is achieved in terms of detecting flooded areas. The technique is recently applied to post-flood scene understanding.

MLP models have assisted UAVs with route planning [205], [206]. A UAV is utilized to assist route planning and harvest volume measurement for unmanned agricultural harvesting equipment in [205]. This is motivated by the fact that some branches of US agriculture lose 30% of their harvest due to the inability to harvest on time. The UAV carries multi-spectral cameras. Different neural networks are tested to analyze the multi-spectral images, estimate harvest volume, and identify various obstacles in the field. Considering a linear network with three neurons in the input layer, the authors of [205] test the MLP with three neurons in the hidden layer, generalized regression network with thousands of neurons in the hidden layer, or radial-basic function with hundreds of neurons in the

hidden layers. The results indicate the radial-basic function with 154 neurons provides the best accuracy in testing data.

7.1.2 Convolution Neural Network for Image Processing

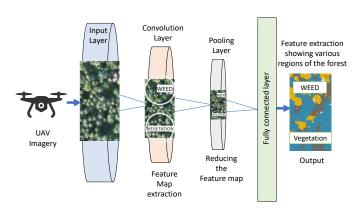


Fig. 14: Layout of CNN performing feature extraction and classification of drought areas and vegetation using UAV-captured forest imagery.

CNN is commonly used to classify, and segment remotely sensed imagery due to its prowess in in-depth extraction features. In Figure 14, we present an example of UAV forest imagery where CNN is employed to extract various features of the forest, such as vegetation and dry areas. CNN has been used in several multi-object tracking methods [299] for online and real-time applications to effectively associate objects. Ill-conditioned radio connections between the UAV and the base can degrade the resolution and precision of videos or images sent to the base, giving rise to difficulties in image analysis. These adverse environments can result in packet loss and wastage of bandwidth. The authors of [300] propose an Optimal Strategy Library (OSL) for video encoding, which can adapt to the packet loss rate and bandwidth of the radio connections between the UAV and the base. This method facilitates encoding video sequences and recovering partially corrupted videos.

The authors of [196] use CNN-based approaches for slope failure detection from UAV remote sensing imagery. The precision and accuracy assessment of the CNN approach in their experiment levelled to almost 90% in the imagery of a moving terrain. Similar precision and accuracy assessments of over 90% are achieved using CNN in several image classification-oriented applications [197]. UAV-based high-throughput phenotyping using high-resolution multispectral imaging is enabled using CNN-based techniques. CNN with sufficient training is used in this application for classification and segmentation. Alongside a steady throughput, CNN is able to provide almost an accuracy of 99%. The authors of [301] apply UAVs with video cameras installed to carry out search and rescue avalanche survivors. The pictures presenting avalanche debris captured by the UAV are analyzed using a trained CNN to detect useful features and signs of survivors. A linear Support Vector Machine (SVM) is trained and concatenated to the CNN to help the object detection. CNN extracts the data from

TABLE 7: Applications realized though CNN-aided UAVs

Paper	Technique used	Application
[299]	Faster-region CNN	Multi-object tracking
[196]	Unlabeled CNN	Slope failure detection
[197]	Multi spectral CNN	Multi-spectral imaging
[301]	SVM-CNN	Avalanche search and rescue applications
[302]	SVM-CNN	Image feature extraction
[303]	OverFeat	Image localization
[304]	Nazr-CNN	Image segmentation
[196]	R-CNN	Image detection and localization
[199]	R-CNN	Image detection and localization
[198]	Lightweight CNN	Autonomous tracking

the image for prediction. Due to its efficiency in terms of accuracy and precision, CNN is used in extracting the features of the image regardless of spatial resolution, and spectral bands [302].

CNN is predominantly used in imaging and related applications, due to its prowess in computer vision-based tasks, such as localization [303], object detection [196], [199], and image segmentation [304]. Some application domains [301] use CNN to classify the UAV images to assist rescue operations. One of the significant drawbacks of CNN is that the process of segmentation is very detailed, and it is time-, energy- and resource-consuming. Several techniques, such as recurrent CNN (R-CNN) [305], were developed to overcome the process of exhaustive processing. In [302], UAV imagery applications using R-CNN are able to obtain better accuracy in detection with more acceptable image resolutions.

The authors of [198] propose a lightweight CNN architecture that runs efficiently on embedded processors. The aforementioned lightweight network accelerates the execution of the model without any dire trade-off on the overall accuracy. An energy-aware design for Vision-Based Autonomous Tracking and Landing of a UAV was proposed by [306]. They use a marker detection algorithm that runs with marginal energy overhead, simultaneously adapting the QoS level of CNN results for a considerable power saving. In Table 7, we tabulate some of the variants of CNN and the applications they support.

CNN does not encode the position and orientation of an object. CNN can sometimes be time-consuming as the classification and segmentation are performed in detail. The layers that are closer to the CNN input help in classifying simple features, such as edges, corners, endpoints, etc. When CNN has more layers, the training process takes longer. This drawback can be alleviated by the usage of several lightweight CNN models that do not demand more potent GPUs for computing.

Recurrent Neural Networks (RNN) have been considered to enhance the CNN in the processing of images taken by UAVs. In [204], an integration of densely connected CNN and RNN networks is proposed. The dense connection helps improve the information flow and gradients across the network, which further helps in the training process of deeper networks while still reducing over-fitting issues. An accuracy of 96% is reported on a real-world dataset.

7.2 Unsupervised Learning for UAV Feature Extraction

Similar to image feature extraction, unsupervised ML strategies can also enable radio feature extraction and can be used to extract features, such as received signal strength and channel strength. GAN, which can discriminate local datasets, has been heavily featured for radio feature extraction.

7.2.1 Generative Adversarial Network for Image Extraction

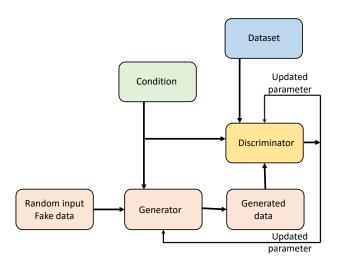


Fig. 15: Generative adversarial network framework shown in [146], where each UAV has a condition sampler, a generator, a discriminator and a local dataset

The authors of [217] study a GAN-based pixel-wise image classification in UAV-assisted crop monitoring, where a generator is formulated to create real images, making a discriminator extract features and improve its learning accuracy on the pixel classification. In [307], GAN is studied with a dual-stream representation learning model to identify small objects from low-resolution UAV images. In coupling with an autoencoder, a GAN can decompose a low-resolution image into low-frequency and high-frequency components. The missing information in the decomposed components can be recovered by training the GAN. Moreover, GAN-based remote sensing and image processing have also been studied extensively; see [215], [216], [308], [309], [310], [311], [312].

7.2.2 Generative Adversarial Network for Radio Feature Extraction

Other than imagery features, radio propagation, e.g., received signal strength (RSS) [313], is another important feature, which can be used to design the flight trajectory of UAVs, maintain their connectivity, and schedule radio communication resources.

In [146] and [314], the UAV trains a local GAN for mmWave channel distribution estimation according to the

captured air-to-ground and air-to-air channel information. A distributed cooperative learning framework based on the GAN allows the UAV to learn the channel distribution from other agents while avoiding revealing the real measured data or the trained channel model to the other agents. Moreover, GAN is integrated with a long short-term memory (LSTM) to maximize the sum rate of UAV-assisted wireless communications [229]. LSTM is an artificial RNN architecture used in deep learning. LSTM utilizes feedback connections for learning. The GAN-LSTM framework is trained at the UAVs to learn the optimal resource allocation, e.g., transmission power, spectrum allocation, communication schedule, and trajectories.

7.3 Lessons Learned

A UAV system can be trained through inputs that include images captured by the UAV to create corresponding output labels, such as objects or feature classes. The processing of data includes tasks, such as resizing the images, normalizing the pixel values, and augmenting the data with techniques (e.g., rotation, flipping, and cropping). With their capability of processing data and efficiently extracting features, CNN and MLP have been at the forefront of enabling UAV-aided imagery applications [315]. These techniques have the capability to perform semantic segmentation, where each pixel in an image can be classified into different categories, such as ground, vegetation, and water.

Adversarial networks can also aid in imagery and radio feature extraction, and meet the demands of accuracy and image precision. Data augmentation, using GANs, can generate synthetic images of objects, terrain, and other features. More data can be generated for training deep learning models without the need for additional data collection [316]. GANs can also be used for image enhancement, noise reduction, and super-resolution, improving the quality of UAV images [317] and making them more suitable for perception and feature extraction tasks. However, some methods require larger computational resources. The layer of AI added to these applications can also be used to interpret the aforementioned features and model the features.

8 ML FOR FEATURE INTERPRETATION AND RE-GENERATION

ML has great potential to improve processes and aid decision-making in various application domains. The concepts of interpretability and regeneration in ML are possible through decision trees, data clustering, and regression models. Supervised learning strategies, such as LR, use regressive stochastic configurations to efficiently interpret the features captured by UAVs in the context of three-dimensional spaces [318]. Feature interpretation has also been used to assist navigation through semi-supervised clustering models. The regenerative capabilities of the ML algorithm help fast model the environment and, in turn, assist the safe cruise of the UAVs based on the probabilistic knowledge of the environment. GMM has been extensively used to model the environments and assist in flight path decisions.

8.1 Supervised Learning-Based Feature Interpretation

8.1.1 Feature interpretation by Linear Regression

Increasing the usage of UAVs has been witnessed in environmental monitoring and crop surveillance. The main application of UAVs is to collect sensing information via onboard sensors such as cameras, infrared sensors, etc. The commonly used tool for processing sensory data is LR and some variants. Regression analysis is a domain under supervised ML. This strategy aims at modelling the relationship between a certain number of features and a continuous target variable. This results in a quantitative result to define and interpret the underlying features. The authors of [221] develop and validate a UAV-based air pollution measurement system. An LR model is adopted to estimate how the sensor position influences the measurement of pollutant concentration. Guidelines are provided on the development of a UAV system to detect point source emissions. The authors of [222] aim to develop the relationship between the crop coefficient and the normalized difference vegetation index for evapotranspiration estimation. Besides the LR model, the authors of [222] also use a deep stochastic configuration networks model to build the relationship.

The authors of [319] use a UAV with a camera to calculate visible band vegetation indices and plant height to estimate biomass. The multiple LR model is used to combine the plant height information and the vegetation indices. In [320], to evaluate the health condition of wetland ecosystems, the structure from motion (SfM) approach was adopted to map a field with overlapping photos captured by a UAV. The vegetation indices and SfM cloud points can potentially describe the aquatic plants' growth conditions, which can be utilized for designing an LR model.

Some other regression models have been utilized to extract models from the sensory data. The study conducted in [223] focuses on the monitoring of water quality conditions and analyzes the near-infrared (NIR) data captured by a UAV using a fuzzy regression model. The authors of [321] consider the issue of bathymetric mapping. With the collected RGB images, the authors use a geographically weighted regression (GWR) model and show that the developed GWR model successfully alleviates the biases of the multiple LR model. The authors of [322] investigate the quantitative estimation of soil salinity. A piece of electromagnetic induction equipment and a hyperspectral camera is used to collect data, and a random forest regression model is developed.

LR is a supervised MP method that is easy to implement. However, its major shortcoming lies in the assumption of the linearity between dependent and independent variables. Assuming the existence of a straight-line relationship often leads to incorrect models. In addition, this method is prone to noise and over-fitting. In particular, it cannot be used in cases where the number of features is larger than that of the observations as a result of which an over-fitting model is built.

8.2 Semi-supervised Learning for UAV-Based Feature Regeneration

Semi-supervised learning has been extensively used in UAV-based feature extraction and prediction. These strate-

gies have been able to provide forecasts to enable IoT applications with non-trivial QoS requirements. Feature interpretation is vital to avoid embedded biases in a learning model. Interpretations help to determine how an ML algorithm arrives at its predictions. The usage of interpretation can be extrapolated to measure the effects and trade-offs in an ML model.

8.2.1 Gaussian Mixture Model for Environment Modelling

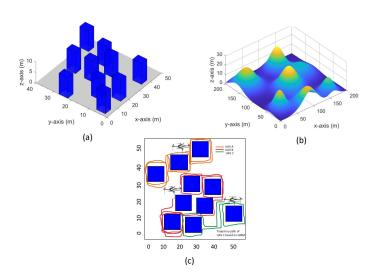


Fig. 16: Environment modeling and regeneration for trajectory planning using GMM: (a) the modeling of the locations of buildings across axes; (b) GMM with the approximate spatial distribution; and (c) the routes of the deployed UAVs through the considered area to maximize the detection probability based on the GMM.

GMM is used to model two-dimensional complexshaped, static obstacles and help prevent UAVs from collisions. In [226], given the prior probabilistic knowledge of the obstacles, a GMM is generated to construct the potential field of the area of interest. By following the standard GMM approximation steps, the EM method is used to iteratively estimate the parameters of GMM and allow the GMM to approach the known distribution of the obstacles. The potential field can be generated by taking derivatives over the GMM. The flight paths of UAVs can be obtained by following the field arrows. Qiao et al. [227] propose a trajectory prediction model, named GMTP, which models the complex motion patterns based on GMMs and clusters the trajectory data into distinct components. As a result, the possible trajectories can be inferred by carrying out Gaussian process regression in TensorFlow probability.

GMM is also applied to model the heatmap of the probabilities of finding an object in an area. A UAV is employed to execute a search mission in [225], where the probability of finding an anticipated object is maximized by producing an efficient flight path. Different probabilities are modelled to detect objects in different parts of the considered area, depending on the environmental parameters, e.g., foliage coverage, shadowing, and illumination conditions. GMM is employed to approximate the spatial distribution of the probabilities over the considered area

using the "Accord.Machine Learning" library in the "Accord.NET" framework [323] to estimate model parameters. The GMM model provides a probabilistic mission difficulty map for the search mission and allows the different parts of the area to be prioritized hierarchically for the search. A few heuristics, namely, Top2 and TopN, are designed to hierarchically route the UAV through the considered area to maximize the detection probability.

GMM is further integrated with the celebrated horizon control to plan the trajectories of multiple UAVs dispatched to search a complex environment [224]. As done in [76], GMM is employed to approximate the *a priori* known probability of finding the object. The search area is accordingly divided and prioritized. The receding horizon control, also known as the model predictive control (MPC), is deployed at each of the UAVs to plan their flight paths on the fly for target search, collision avoidance, and simultaneous arrival at a destination. Cooperation among the UAVs is needed to maximize the predicted mission payoff, where the UAVs notify each other of their flight paths by regular broadcast.

Additionally, GMM can model the spatial distribution of radio traffic to assist with the deployment of BSs, including UAV-BSs. In [85], a cellular network is considered, which consists of multiple UAV-based aerial BSs, ground BSs, and a set of user terminals on the ground served by the UAVs and BSs. It is crucial to predict traffic congestion for optimal placement of the UAVs, e.g., to minimize UAVs' energy consumption on communication as well as relocation. By using a weighted expectation-maximization algorithm, a GMM is generated to model the traffic distribution. Simulations show that this method can reduce UAVs' energy consumption on communication by 20% and on mobility by 80%, as compared to heuristic-based alternatives.

8.3 Lessons Learned

A trained model based on feature extraction that includes techniques, such as edge detection and segmentation, can be used to accurately regenerate the features in new UAV imagery [324]. This can be done by feeding the imagery into the model and having it predict the features based on the extracted features. Discovering patterns and relationships in data without prior knowledge or labeling is also feasible through unsupervised learning techniques [325]. Probabilistic models, such as GMM, also have been used in modeling spatial distribution and classifying the features and predicting them [326]. These methods are very accurate when there is enough prior data in the environment to process. With feature extraction and interpretation, the advancement of ML techniques opens the doors to complex applications, such as UAV control and navigation.

9 CHALLENGES, OPEN ISSUES, AND DISCUSSION

As revealed in this survey, considerable effort has been devoted to ML-based designs of the four key elements of UAV operations and communications, i.e., joint trajectory and mission planning, aerodynamic control and operation, perception and feature extraction, and feature interpretation and regeneration. However, little progress has been witnessed to jointly and holistically design an ML-based,

end-to-end solution to closely integrate the four elements of efficiency, reliability, and quality assurance [327].

Such a holistic, end-to-end ML design of the four elements is important, due to the fact that UAVs are increasingly equipped with intelligence and autonomy and deployed in teams for sophisticated operations, such as safety and security surveillance [9], [328], environmental survey, and objective detection [329], disaster rescue [82], and animal herding [330]. Moreover, there is a growing demand for having UAVs work collaboratively with humans to form human-UAV teams [331].

When designing holistically the end-to-end ML solution for sophisticated operations and collaborations, the following challenges arise.

9.1 Support for IoT with Minimal Prior Data

With the growth of the UAV market speculated within the next decade and the increasing number of IoT applications supported by UAVs, air traffic will exponentially increase. UAVs, with the aid of ML algorithms, must identify the authorized airspace restrictions, synchronize with other nearby aircraft paths, and plan their trajectory to ensure the safety of the UAV, other flying objects in the environment, ground pedestrians and properties [332]. It must also aim at task completion while providing an equal priority to meet the aforementioned demands [333]. Since data are essential for data-driven ML algorithms, a typical issue is the lack of prior data about the environment changes, or the unexpected events around the operation (e.g., other UAVs' cruise paths) [334]. There is a need for some offline training data that can be used for the operations and communications of UAVs.

9.2 Increasing Energy Requirement vs. Finite Battery

ML operations can be computationally expensive and energy-hungry. Lower levels of feature extraction and the online training of DRL modules demand significant computational resources [335].

Limited battery and onboard processing capabilities of the UAVs restrict the applications of ML-based techniques to onboard object detection, depth prediction, target tracking, and localization [336]. Practical constraints in accordance with the computational power and real-time parallel data processing heavily impact the design and implementation of ML solutions for UAV-aided applications.

There is a need for investigation and verification of energy-efficient AI/ML-aided aerial systems, especially in line with the computation efficiency and hardware design. Some recent advancements propose a combination of a variety of ML techniques to predict the outputs cooperatively and thus improve computational efficiency. There is also a need for lightweight ML techniques, e.g., R-CNN and SNN, that do not heavily impose demands on the underlying system. This gives rise to a challenge for developing suitable embedded hardware and software, and the need for more efficient ML architectures.

Most commercially available UAVs are powered by onboard batteries or fuel. Due to the payload limitation, many UAVs can fly for a short time. To enable a longdistance flight, a novel idea of UAV collaborating with public transport systems is proposed [6], [337]. The UAVs can rest on the roof of public transport vehicles, and turn off their motors for energy saving. If charging facilities are installed, the UAVs' batteries can also be recharged. This would be a solution to the long-time operation of UAVs in a smart city. The UAVs need to be embedded with advanced decision-making, planning, navigation, and control systems to conduct various actions, such as deciding which vehicle to travel with, predicting the vehicle's arrival time, etc.

Additionally, there are inherent trade-offs between the computing demand and energy budget in UAV platforms [338]. For instance, when using feature extraction methods to achieve higher accuracy in a model, a UAV may suffer from a higher requirement of computational resources, more significant latency to reach the convergence of its ML model, faster depletion of energy, and hence a much shorter UAV mission time. A quick depletion of energy reserve could limit the manoeuvrability of the UAVs at a later stage, compromising mission quality and completion [103].

Additionally, there are also complex UAV applications with multiple conflicting objectives. ML algorithms, such as reinforcement learning, can suffer from difficulties to converge, because of many different objectives and penalties [339].

9.3 UAV Cooperation Without Persistent Connectivity

By employing UAV teams or swarms, the actions of the UAVs are individually trained at each UAV with independent state observations, e.g., to achieve fast object detection or environment mapping [340]. The action of a UAV at the current network state not only determines the next network state but also influences the actions of all other UAVs in the future [341]. As a result, the network state observed by a UAV can be quickly outdated, since the network state has been transferred due to an action of another UAV [342]. In this sense, multi-agent DRL would undergo a substantially long convergence time in multi-UAV networks, or even divergence. A potential solution can be sharing online the action and state observations among the UAVs so that joint action can be trained for all the agents. However, this requires all the UAVs to maintain consistent and reliable wireless connections, which could be challenging in practice [343].

9.4 Privacy and Security of UAV Communications

To coordinate the training of multiple collaborative UAVs' actions, some private information, such as the network states and rewards, needs to be shared among the UAVs. Concerns arise from privacy and data security. Due to the broadcast nature of wireless channels, the UAVs' transmissions for updating the training environment of the agents are vulnerable to eavesdropping and message modification attacks [344], [345]. An adversary can potentially maliciously manipulate the action training of the UAVs, which destroys the applicability of multi-agent ML to real-world UAV networks. Although distributed training can address the private information leakage issue, each UAV has to conduct supervised learning to pre-process the prior knowledge of network states in the environment [346]. It is noted

that this environmentally sensitive information requires a considerable effort to obtain, e.g., recording the network state values of every movement of the UAVs along the trajectories in advance.

9.5 Support for Heterogeneous UAV Swarms

Cooperative UAVs are playing increasingly important roles in precision agriculture [347] and disaster management [348]. A UAV swarm can be heterogeneous and consists of UAVs of different types, sizes, features, and functionalities with a diverse variety of processing capabilities and GPUs. These differences will have a dire impact on their manoeuvrability, computing capability, communication range, and response delays. When we take an ML algorithm, e.g., DRL, to learn and predict the environment, the actions and the environment are expected to be updated synchronously (e.g., per episode). The delays pertaining to the heterogeneous nature of the UAVs may considerably slow down the convergence [42]. Efficient offloading techniques and methods must be developed to improve real-time synchronization despite the diverse features of heterogeneous UAVs.

9.6 Responsible ML for UAVs Interacting With Reactive Objects

There is growing acknowledgement that the best results occur when humans work collaboratively with machines (e.g., BMW reports human/robot teams were about 85% more productive than the old assembly lines [349]). Humans and UAVs can team up and cooperate in rescue, firefighting, and public safety and security. A human-UAV team must have a shared understanding of the physical world and ensure its members' safety and security. The team also requires its members to understand each other's capabilities and roles and identify intent (which is consistent with the idea of human-machine shared control [350]). These requirements pose significant scientific challenges (e.g., how to develop situational awareness in UAVs and enable them to act cooperatively, recognize humans' intent, and distribute decision-making processes). The science of harnessing complementary human and machine intelligence represents a significant knowledge and capability gap.

Higher-level abstractions, such as UAV supervision and planning systems, have garnered little attention from the research community. Most ML methods designed for UAVs are for sensing tasks, such as traffic detection [351] and classification of data. Little investigation has been conducted on the interaction between UAVs and reactive objects, such as humans and animals. Complex behaviours feature the systems involving such interactions. One example is the interaction of UAVs and animals, such as sheep, for herding purposes. To achieve the goal, it is important to understand how the sheep would react to the presence of UAVs. Another example is human-UAV teams, where human participants could react differently to the same action of UAVs under different contexts. The use of supervised learning in these systems could be inappropriate, as most datasets are collected without UAVs.

9.7 Experimental Prototyping and Validation

The ML tools, such as CNN, RNN, K-means, and GMM, are often implemented and tested on PyTorch or Google TensorFlow (i.e., the two most widely used ML platforms) for feature extraction and analysis of UAV control and communications. A real-world testbed with multiple UAVs needs to be built to train the ML models to collect large amounts of data. Such a system requires the UAVs to be highly cooperative for autonomous flight and minimize human intervention. A non-trivial effort would be required to deliver a prototype of the system. The DRL tools, e.g., single/multi-agent DQN [78] or DDPG [83], are often designed for trajectory planning, flight control, and mission schedule of UAV-assisted systems. Unfortunately, using real-world datasets and testbeds to validate DRL techniques is challenging. The reason is that DRL interacts with the environment and makes decisions that can lead to further changes in the environment. Particularly, the decision of a UAV on its flight control and communication schedule can affect the statuses of not only the scheduled ground nodes in the training environment but also all the unscheduled nodes as well [352]. To this end, a static real-world dataset, which does not interact with the UAVs and respond to the UAV's decisions, would be inadequate to evaluate the DRL techniques.

9.8 Theory and Implementation of RL/DRL for UAV Attitude Control

Existing autopilot systems of UAVs are based primarily on the PID control systems. This type of control system has demonstrated excellent performance in stable environments [353]. In unpredictable and harsh environments, however, more sophisticated control is needed. Intelligent flight control systems are a new option to address the shortcomings of the PID control systems by incorporating RL/DRL techniques. Recent publications have demonstrated the effectiveness of RL/DRL on auto-piloting and navigation [354], [355]. An emerging direction is to use RL/DRL for attitude control [356]. However, the theoretical aspects of how accurate RL/DRL approaches can be achieved and how well they can tolerate uncertainties are unclear. Moreover, since a reward is required in RL, some general guidelines on the design of the reward need to be holistically investigated to achieve satisfactory attitude control.

9.9 Meta-learning and Transfer Learning for UAV Operations

Over recent years, new RL techniques, such as metalearning and transfer learning, have been used to enable UAV-aided applications. Meta-learning uses meta-data that includes the properties of the algorithm used and even the learning tasks to define the output [143]. As most of the classic ML techniques require higher operational costs and strain heavily on larger data sets, methods such as metalearning can fill in to meet the rising demands of ML-aided UAV applications [357].

On the other hand, transfer learning aims at eliminating the need to process a large chunk of data to reach a decisive output [358]. It shortens the training time by encompassing a pre-trained learning model with much less training data [359]. Transfer learning uses the stored knowledge obtained from solving a problem and then reuses the knowledge for a similar problem to obtain an optimal solution. This can be useful to meet the challenges, where less prior data is available in a UAV control and communication system.

10 CONCLUSION

The amalgamation of UAV and ML techniques adds a new layer of AI to the existing UAV-aided applications, by improving communications, feature extraction, prediction, planning, control, and operations. This survey presented an extensive overview of critical ML techniques used in UAV operations and UAV-aided communications and IoT applications. We first provided an in-depth review of the existing surveys and tutorials on UAV communications. Then, we discussed the key performance indicators and ML tools used in UAV operations and communications. Specifically, we classified different ML techniques based on their applications to feature extraction, environment interpretation, planning and scheduling, and control and operation in UAV operations and communications.

The survey revealed that different ML techniques dominate the applications of ML to the four key modules of UAV operations and communications, namely feature extraction, environment modelling, planning and scheduling, and control and operations. For instance, CNN has been predominately applied to UAV image processing. DRL is increasingly demonstrating its potential for online UAV control and communication scheduling. The survey also showed that there is an increasing trend to integrate different ML modules closely to couple some of the UAV control modules tightly. For example, RNN has been utilized to enhance feature extraction and provide enhanced inputs to DRL for fast exploration and exploitation of UAV actions. However, little to no effort has been devoted to an ML-based endto-end solution to UAV operations and communications, from feature extraction to control and operation. Last but not least, the security, reliability, and trustworthiness of ML in UAV operations and applications is a white space and deserves significant attention before the full automation of UAVs comes to fruition.

ACKNOWLEDGEMENT

This work is supported by the CISTER Research Unit (UIDP/UIDB/04234/2020) and project ADANET (PTDC/EEICOM/3362/2021), financed by National Funds through FCT/MCTES (Portuguese Foundation for Science and Technology).

REFERENCES

- U. Market, "The global UAV market research dive report 2015– 2025," Ref Cpde: DF0060SR, Jan, 2015.
- [2] X. Yuan, Z. Feng, W. Ni, Z. Wei, R. P. Liu, and J. A. Zhang, "Secrecy rate analysis against aerial eavesdropper," *IEEE Trans. Comm.*, vol. 67, no. 10, pp. 7027–7042, 2019.

- X. Yuan, Z. Feng, W. Ni, R. P. Liu, J. A. Zhang, and W. Xu, "Secrecy performance of terrestrial radio links under collaborative aerial eavesdropping," IEEE Trans. Info. Forensics Security, vol. 15,
- S. Hu, W. Ni, X. Wang, and A. Jamalipour, "Disguised tailing and video surveillance with solar-powered fixed-wing unmanned aerial vehicle," IEEE Transactions on Vehicular Technology, vol. 71, no. 5, pp. 5507-5518, 2022.
- S. Hu, W. Ni, X. Wang, A. Jamalipour, and D. Ta, "Joint optimization of trajectory, propulsion, and thrust powers for covert UAV-on-UAV video tracking and surveillance," IEEE Trans. Info. Forensics Security, vol. 16, pp. 1959-1972, 2021.
- B. Liu, W. Ni, R. P. Liu, Q. Zhu, Y. J. Guo, and H. Zhu, "Novel integrated framework of unmanned aerial vehicle and road traffic for energy-efficient delay-sensitive delivery," IEEE Trans. Intelligent Transportation Syst., pp. 1–16, 2021.
- R. Ma, R. Wang, G. Liu, H.-H. Chen, and Z. Qin, "UAV-assisted data collection for ocean monitoring networks," IEEE Network, vol. 34, no. 6, pp. 250-258, 2020.
- A. Islam, K. Sadia, M. Masuduzzaman, and S. Y. Shin, "Bumar: A blockchain-empowered UAV-assisted smart surveillance architecture for marine areas," in Proceedings of the International Conference on Computing Advancements, 2020, pp. 1–5.
- H. Huang, A. V. Savkin, and W. Ni, "Online UAV trajectory planning for covert video surveillance of mobile targets," IEEE Trans. Automation Sci. Eng., pp. 1–12, 2021.
- A. Alioua, H.-e. Djeghri, M. E. T. Cherif, S.-M. Senouci, and H. Sedjelmaci, "UAVs for traffic monitoring: A sequential gamebased computation offloading/sharing approach," Computer Networks, vol. 177, p. 107273, 2020.
- [11] H. Huang, A. Savkin, and W. Ni, "Navigation of a UAV team for collaborative eavesdropping on multiple ground transmitters," IEEE Trans. Veh. Technol., pp. 1-1, 2021.
- H. Huang, A. V. Savkin, and W. Ni, "Decentralized covert and collaborative radio surveillance on a group of mobile ground nodes by a UAV swarm," in Proc. INDIN, vol. 1, 2020, pp. 307-
- [13] S. Hu, X. Yuan, W. Ni, and X. Wang, "Trajectory planning of cellular-connected UAV for communication-assisted radar sensing," IEEE Transactions on Communications, vol. 70, no. 9, pp. 6385-6396, 2022.
- [14] M. A. Uddin, A. Mansour, D. L. Jeune, M. Ayaz, and E.-H. M. Aggoune, "UAV-assisted dynamic clustering of wireless sensor networks for crop health monitoring," Sensors, vol. 18, no. 2, p. 555, 2018.
- M. Mozaffari, W. Saad, M. Bennis, and M. Debbah, "Wireless communication using unmanned aerial vehicles (UAVs): Optimal transport theory for hover time optimization," IEEE Transactions on Wireless Communications, vol. 16, no. 12, pp. 8052–8066, 2017.
- C. Qiu, Z. Wei, X. Yuan, Z. Feng, and P. Zhang, "Multiple UAV-mounted base station placement and user association with joint fronthaul and backhaul optimization," IEEE Transactions on
- Communications, vol. 68, no. 9, pp. 5864–5877, 2020.
 [17] Y. Zeng, R. Zhang, and T. J. Lim, "Throughput maximization for UAV-enabled mobile relaying systems," IEEE Transactions on Communications, vol. 64, no. 12, pp. 4983-4996, 2016.
- K. Li, N. Lu, J. Zheng, P. Zhang, W. Ni, and E. Tovar, "BloothAir: A secure aerial relay system using Bluetooth connected autonomous drones," ACM Trans. Cyber-Phys. Syst., vol. 5, no. 3, Apr. 2021. [Online]. Available: https://doi.org/10.1145/3448254
- B. Li, Z. Fei, and Y. Zhang, "UAV communications for 5G and beyond: Recent advances and future trends," IEEE Internet of Things Journal, vol. 6, no. 2, pp. 2241-2263, 2018.
- A. V. Savkin, H. Huang, and W. Ni, "Securing UAV communication in the presence of stationary or mobile eavesdroppers via online 3D trajectory planning," IEEE Wirel. Comm. Lett., vol. 9, no. 8, pp. 1211-1215, 2020.
- M. Narang, S. Xiang, W. Liu, J. Gutierrez, L. Chiaraviglio, A. Sathiaseelan, and A. Merwaday, "UAV-assisted edge infrastructure for challenged networks," in 2017 IEEE Conference on Computer Communications Workshops (INFOCOM WKSHPS). IEEE, 2017, pp. 60–65.
- C. Sun, W. Ni, and X. Wang, "Joint computation offloading and trajectory planning for UAV-assisted edge computing," *IEEE* Trans. Wirel. Comm., vol. 20, no. 8, pp. 5343–5358, 2021. S. Jeong, O. Simeone, and J. Kang, "Mobile edge computing via a
- UAV-mounted cloudlet: Optimization of bit allocation and path

- planning," IEEE Transactions on Vehicular Technology, vol. 67, no. 3, pp. 2049-2063, 2017.
- K. Lu, J. Xie, Y. Wan, and S. Fu, "Toward uav-based airborne [24] computing," IEEE Wireless Communications, vol. 26, no. 6, pp. 172-179, 2019.
- Y. Qian, F. Wang, J. Li, L. Shi, K. Cai, and F. Shu, "User association [25] and path planning for UAV-aided mobile edge computing with energy restriction," IEEE Wireless Communications Letters, vol. 8, no. 5, pp. 1312-1315, 2019.
- M. Erdelj and E. Natalizio, "UAV-assisted disaster management: Applications and open issues," in 2016 international conference on computing, networking and communications (ICNC). IEEE, 2016, pp. 1-5.
- N. Zhao, W. Lu, M. Sheng, Y. Chen, J. Tang, F. R. Yu, and K.-K. Wong, "UAV-assisted emergency networks in disasters," IEEE Wireless Communications, vol. 26, no. 1, pp. 45-51, 2019.
- K. Li, W. Ni, X. Wang, R. P. Liu, S. S. Kanhere, and S. Jha, "Energyefficient cooperative relaying for unmanned aerial vehicles," IEEE Trans. Mobile Computing, vol. 15, no. 6, pp. 1377–1386, 2016.
- B. Alzahrani, O. S. Oubbati, A. Barnawi, M. Atiquzzaman, and D. Alghazzawi, "UAV assistance paradigm: State-of-the-art in applications and challenges," Journal of Network and Computer Applications, vol. 166, p. 102706, 2020.
- X. Yuan, Z. Feng, W. Ni, Z. Wei, R. P. Liu, and C. Xu, "Connectivity of UAV swarms in 3D spherical spaces under (un)intentional ground interference," IEEE Trans. Veh. Technol., vol. 69, no. 8, pp. 8792-8804, 2020.
- [31] C. Sun, W. Ni, and X. Wang, "Computation offloading and trajectory design for UAV-assisted mobile computing systems," in Proc. WCSP, 2020, pp. 528-533.
- Q. Cui, X. Zhang, W. Ni, and P. Zhang, "Big data analytics for intelligent management of autonomous vehicles in smart cities,' Communication Technologies for Networked Smart Cities, vol. 90, p. 201, 2021.
- Q. Cui, Y. Wang, K.-C. Chen, W. Ni, I.-C. Lin, X. Tao, and P. Zhang, "Big data analytics and network calculus enabling intelligent management of autonomous vehicles in a smart city, IEEE Internet Things J., vol. 6, no. 2, pp. 2021–2034, 2019
- Y. Ren, Q. Cui, X. Zhao, Y. Wang, X. Huang, and W. Ni, "Data-driven intelligent management of energy constrained autonomous vehicles in smart cities," in Cognitive Radio-Oriented Wireless Networks, G. Caso, L. De Nardis, and L. Gavrilovska, Eds. Cham: Springer International Publishing, 2021, pp. 112–125.
- M. I. Jordan and T. M. Mitchell, "Machine learning: Trends, perspectives, and prospects," Science, vol. 349, no. 6245, pp. 255-260, 2015.
- M. Samir, S. Sharafeddine, C. M. Assi, T. M. Nguyen, and [36] A. Ghrayeb, "UAV trajectory planning for data collection from time-constrained IoT devices," *IEEE Transactions on Wireless Com*munications, vol. 19, no. 1, pp. 34-46, 2019.
- J. Liu, P. Tong, X. Wang, B. Bai, and H. Dai, "UAV-aided data collection for information freshness in wireless sensor networks," IEEE Transactions on Wireless Communications, vol. 20, no. 4, pp. 2368-2382, 2020.
- D. Cao, Z. Yin, W. Yang, and G. Kang, "An energy-efficient transmission scheme for buffer-aided UAV relaying networks," in 2019 IEEE International Conference on Signal Processing, Communications and Computing (ICSPCC). IEEE, 2019, pp. 1-5.
- S. Hu, X. Chen, W. Ni, X. Wang, and E. Hossain, "Modeling and analysis of energy harvesting and smart grid-powered wireless communication networks: A contemporary survey," IEEE Trans. Green Comm. Networking, vol. 4, no. 2, pp. 461-496, 2020.
- X. Chen, W. Ni, X. Wang, and Y. Sun, "Optimal quality-of-service scheduling for energy-harvesting powered wireless communications," IEEE Trans. Wirel. Comm., vol. 15, no. 5, pp. 3269-3280,
- A. Mukherjee, P. Mukherjee, D. De, and N. Dey, "iGridEdge-Drone: hybrid mobility aware intelligent load forecasting by edge enabled internet of drone things for smart grid networks," International Journal of Parallel Programming, vol. 49, no. 3, pp. 285-325, 2021.
- X. Lyu, C. Ren, W. Ni, H. Tian, R. P. Liu, and E. Dutkiewicz, "Optimal online data partitioning for geo-distributed machine learning in edge of wireless networks," IEEE J. Select. Areas Comm., vol. 37, no. 10, pp. 2393–2406, 2019.
- G. J. Sutton, J. Zeng, R. P. Liu, W. Ni, D. N. Nguyen, B. A. Jayawickrama, X. Huang, M. Abolhasan, Z. Zhang, E. Dutkiewicz, and

- T. Lv, "Enabling technologies for ultra-reliable and low latency communications: From PHY and MAC layer perspectives," *IEEE Comm. Surveys Tutorials*, vol. 21, no. 3, pp. 2488–2524, 2019.
- [44] S. Hu, X. Chen, W. Ni, E. Hossain, and X. Wang, "Distributed machine learning for wireless communication networks: Techniques, architectures, and applications," *IEEE Comm. Surveys Tutorials*, vol. 23, no. 3, pp. 1458–1493, 2021.
 [45] G. Pajares, "Overview and current status of remote sensing
- [45] G. Pajares, "Overview and current status of remote sensing applications based on unmanned aerial vehicles (UAVs)," Photogrammetric Engineering & Remote Sensing, vol. 81, no. 4, pp. 281– 330, 2015.
- [46] B. Mao, F. Tang, Y. Kawamoto, and N. Kato, "Optimizing computation offloading in satellite-UAV-served 6G IoT: A deep learning approach," *IEEE Network*, vol. 35, no. 4, pp. 102–108, 2021.
- [47] X. Zhu, L. Wang, Y. Li, S. Song, S. Ma, F. Yang, and L. Zhai, "Path planning of multi-UAVs based on deep Q-network for energy-efficient data collection in UAVs-assisted IoT," Vehicular Communications, vol. 36, p. 100491, 2022.
- [48] J. Wang, X. Wang, X. Liu, C.-T. Cheng, F. Xiao, and D. Liang, "Trajectory planning of UAV-enabled data uploading for large-scale dynamic networks: A trend prediction based learning approach," IEEE Transactions on Vehicular Technology, 2023.
- [49] Q. Tang, X. Wang, M. Zhang, C. Wu, and X. Jiang, "Image matching algorithm based on improved AKAZE and Gaussian mixture model," *Journal of Electronic Imaging*, vol. 32, no. 2, p. 023020, 2023.
- [50] A. I. Khan and Y. Al-Mulla, "Unmanned aerial vehicle in the machine learning environment," *Procedia Computer Science*, vol. 160, pp. 46–53, 2019.
- [51] M. Alsenwi, Y. K. Tun, S. R. Pandey, N. N. Ei, and C. S. Hong, "UAV-assisted multi-access edge computing system: An energyefficient resource management framework," in 2020 International Conference on Information Networking (ICOIN). IEEE, 2020, pp. 214–219.
- [52] W. Lu, X. Xu, Q. Ye, B. Li, H. Peng, S. Hu, and Y. Gong, "Power optimisation in UAV-assisted wireless powered cooperative mobile edge computing systems," *IET Communications*, vol. 14, no. 15, pp. 2516–2523, 2020.
- [53] M. Li, N. Cheng, J. Gao, Y. Wang, L. Zhao, and X. Shen, "Energy-efficient UAV-assisted mobile edge computing: Resource allocation and trajectory optimization," *IEEE Transactions on Vehicular Technology*, vol. 69, no. 3, pp. 3424–3438, 2020.
- [54] X. Hu, K.-K. Wong, K. Yang, and Z. Zheng, "UAV-assisted relaying and edge computing: Scheduling and trajectory optimization," arXiv preprint arXiv:1812.02658, 2018.
- [55] J. Zhang, L. Zhou, Q. Tang, E. C.-H. Ngai, X. Hu, H. Zhao, and J. Wei, "Stochastic computation offloading and trajectory scheduling for UAV-assisted mobile edge computing," *IEEE Internet of Things Journal*, vol. 6, no. 2, pp. 3688–3699, 2018.
- [56] M.-N. Nguyen, L. D. Nguyen, T. Q. Duong, and H. D. Tuan, "Real-time optimal resource allocation for embedded UAV communication systems," *IEEE Wireless Communications Letters*, vol. 8, no. 1, pp. 225–228, 2018.
- [57] X. Xu, Y. Zeng, Y. L. Guan, and R. Zhang, "Overcoming endurance issue: UAV-enabled communications with proactive caching," *IEEE Journal on Selected Areas in Communications*, vol. 36, no. 6, pp. 1231–1244, 2018.
- [58] M. Chen, M. Mozaffari, W. Saad, C. Yin, M. Debbah, and C. S. Hong, "Caching in the sky: Proactive deployment of cacheenabled unmanned aerial vehicles for optimized quality-ofexperience," *IEEE Journal on Selected Areas in Communications*, vol. 35, no. 5, pp. 1046–1061, 2017.
- [59] S. Chai and V. K. Lau, "Online trajectory and radio resource optimization of cache-enabled UAV wireless networks with content and energy recharging," *IEEE Transactions on Signal Processing*, vol. 68, pp. 1286–1299, 2020.
- [60] M. A. Abd-Elmagid, A. Ferdowsi, H. S. Dhillon, and W. Saad, "Deep reinforcement learning for minimizing age-of-information in UAV-assisted networks," in 2019 IEEE Global Communications Conference (GLOBECOM). IEEE, 2019, pp. 1–6.
- [61] F. Wu, H. Zhang, J. Wu, Z. Han, H. V. Poor, and L. Song, "UAV-to-device underlay communications: Age of information minimization by multi-agent deep reinforcement learning," *IEEE Trans. Commun.*, vol. 69, no. 7, pp. 4461–4475, 2021.
- [62] A. Fotouhi, H. Qiang, M. Ding, M. Hassan, L. G. Giordano, A. Garcia-Rodriguez, and J. Yuan, "Survey on uav cellular communications: Practical aspects, standardization advancements,

- regulation, and security challenges," *IEEE Communications surveys & tutorials*, vol. 21, no. 4, pp. 3417–3442, 2019. C. Yuan, Y. Zhang, and Z. Liu, "A survey on technologies for
- [63] C. Yuan, Y. Zhang, and Z. Liu, "A survey on technologies for automatic forest fire monitoring, detection, and fighting using unmanned aerial vehicles and remote sensing techniques," Canadian journal of forest research, vol. 45, no. 7, pp. 783–792, 2015.
 [64] V. Mithal, G. Nayak, A. Khandelwal, V. Kumar, R. Nemani, and
- [64] V. Mithal, G. Nayak, A. Khandelwal, V. Kumar, R. Nemani, and N. C. Oza, "Mapping burned areas in tropical forests using a novel machine learning framework," *Remote Sensing*, vol. 10, no. 1, p. 69, 2018.
- [65] Y. Xiong, J. Wu, and Z. Chen, "Machine learning wildfire prediction based on climate data," noiselab ucsd edu, 2020.
- [66] N. Khakzad, "Modeling wildfire spread in wildland-industrial interfaces using dynamic Bayesian network," *Reliability Engineer*ing & System Safety, vol. 189, pp. 165–176, 2019.
- [67] I. Goodfellow, J. Pouget-Abadie, M. Mirza, B. Xu, D. Warde-Farley, S. Ozair, A. Courville, and Y. Bengio, "Generative adversarial networks," Communications of the ACM, vol. 63, no. 11, pp. 139–144, 2020.
- [68] M. Bojarski, D. Del Testa, D. Dworakowski, B. Firner, B. Flepp, P. Goyal, L. D. Jackel, M. Monfort, U. Muller, J. Zhang et al., "End to end learning for self-driving cars," arXiv preprint arXiv:1604.07316, 2016.
- [69] B. Li, S. Liang, L. Tian, and D. Chen, "Intelligent aircraft maneuvering decision based on CNN," in *Proceedings of the 3rd International Conference on Computer Science and Application Engineering*, 2019, pp. 1–5.
- [70] W. Lyu, Y. Xiu, J. Zhao, and Z. Zhang, "Optimizing the age of information in RIS-aided SWIPT networks," arXiv preprint arXiv:2111.07318, 2021.
- [71] J. Abdulridha, Y. Ampatzidis, and P. Kakarla, S. C.and Roberts, "Detection of target spot and bacterial spot diseases in tomato using UAV-based and benchtop-based hyperspectral imaging techniques," *Precision Agriculture*, vol. 21, no. 5, pp. 955–978, 2020.
- [72] R. Kestur and M. B. Meenavathi, "Vegetation mapping of a tomato crop using multilayer perceptron (MLP) neural network in images acquired by remote sensing from a UAV," *International Journal of Computer Applications*, vol. 182, no. 13, pp. 13–17, 2018.
- [73] K. O'Shea and R. Nash, "An introduction to convolutional neural networks," arXiv preprint arXiv:1511.08458, 2015.
- [74] A. A. Tamouridou, T. K. Alexandridis, X. E. Pantazi, A. L. Lagopodi, J. Kashefi, D. Kasampalis, G. Kontouris, and D. Moshou, "Application of multilayer perceptron with automatic relevance determination on weed mapping using UAV multispectral imagery," Sensors, vol. 17, no. 10, p. 2307, 2017.
- [75] D. Ebrahimi, S. Sharafeddine, P.-H. Ho, and C. Assi, "Autonomous UAV trajectory for localizing ground objects: A reinforcement learning approach," *IEEE Transactions on Mobile Computing*, vol. 20, no. 4, pp. 1312–1324, 2020.
- [76] A. A. R. Newaz, S. Jeong, H. Lee, H. Ryu, N. Y. Chong, and M. T. Mason, "Fast radiation mapping and multiple source localization using topographic contour map and incremental density estimation," in 2016 IEEE International Conference on Robotics and Automation (ICRA). IEEE, 2016, pp. 1515–1521.
- [77] O. Bouhamed, X. Wan, H. Ghazzai, and Y. Massoud, "A DDPG-based approach for energy-aware UAV navigation in obstacle-constrained environment," in 2020 IEEE 6th World Forum on Internet of Things (WF-IoT). IEEE, 2020, pp. 1–6.
- [78] Y. Emami, B. Wei, K. Li, W. Ni, and E. Tovar, "Joint communication scheduling and velocity control in multi-UAV-assisted sensor networks: A deep reinforcement learning approach," *IEEE Transactions on Vehicular Technology*, 2021.
- [79] K. Li, W. Ni, E. Tovar, and A. Jamalipour, "Deep Q-learning based resource management in UAV-assisted wireless powered IoT networks," in *IEEE International Conference on Communications* (ICC). IEEE, 2020, pp. 1–6.
- [80] K. Li, W. Ni, B. Wei, and E. Tovar, "Onboard double Q-learning for airborne data capture in wireless powered IoT networks," IEEE Networking Letters, vol. 2, no. 2, pp. 71–75, 2020.
- [81] J. Zhou, H. Xu, Z. Li, S. Shen, and F. Zhang, "Control of a tailsitter VTOL UAV based on recurrent neural networks," arXiv preprint arXiv:2104.02108, 2021.
- [82] J. Rajan, S. Shriwastav, A. Kashyap, A. Ratnoo, and D. Ghose, "Chapter 6 – Disaster management using unmanned aerial vehicles," in *Unmanned Aerial Systems*, ser. Advances in Nonlinear Dynamics and Chaos (ANDC), A. Koubaa and A. T. Azar, Eds. Academic Press, 2021, pp. 129–155.

- [83] K. Li, W. Ni, and F. Dressler, "Continuous maneuver control and data capture scheduling of autonomous drone in wireless sensor networks," IEEE Transactions on Mobile Computing, 2021.
- [84] W. Guo, "Partially explainable big data driven deep reinforcement learning for green 5G UAV," in ICC 2020-2020 IEEE International Conference on Communications (ICC). IEEE, 2020, pp. 1–7.
- Q. Zhang, M. Mozaffari, W. Saad, M. Bennis, and M. Debbah, "Machine learning for predictive on-demand deployment of UAVs for wireless communications," in 2018 IEEE Global Communications Conference (GLOBECOM), 2018, pp. 1-6.
- B. Vergouw, H. Nagel, G. Bondt, and B. Custers, "Drone technology: Types, payloads, applications, frequency spectrum issues and future developments," in The future of drone use. 2016, pp. 21–45.
- S. G. Gupta, D. Ghonge, P. M. Jawandhiya et al., "Review of unmanned aircraft system (uas)," International Journal of Advanced Research in Computer Engineering & Technology (IJARCET) Volume, vol. 2, 2013.
- B. Galkin, J. Kibilda, and L. A. DaSilva, "Uavs as mobile infrastructure: Addressing battery lifetime," *IEEE Communications* Magazine, vol. 57, no. 6, pp. 132-137, 2019.
- M. J. Marcus, "Spectrum policy challenges of uav/drones [spectrum policy and regulatory issues]," IEEE Wireless Communications, vol. 21, no. 5, pp. 8-9, 2014.
- Y. Zeng, I. Guvenc, R. Zhang, G. Geraci, and D. W. Matolak, UAV Communications for 5G and Beyond. John Wiley & Sons, 2020.
- X. Chen, Z. Feng, Z. Wei, F. Gao, and X. Yuan, "Performance of joint sensing-communication cooperative sensing UAV network," IEEE Transactions on Vehicular Technology, vol. 69, no. 12, pp. 15545-15556, 2020.
- O. Carholt, E. Fresk, G. Andrikopoulos, and G. Nikolakopoulos, "Design, modelling and control of a single rotor uav," in 2016 24th Mediterranean Conference on Control and Automation (MED). IEEE, 2016, pp. 840-845.
- D. F. Finger, C. Braun, and C. Bil, "A review of configuration design for distributed propulsion transitioning vtol aircraft," in Asia-Pacific International Symposium on Aerospace Technology-APISAT, 2017, pp. 3-5.
- B. Y. Suprapto, M. A. Heryanto, H. Suprijono, J. Muliadi, and B. Kusumoputro, "Design and development of heavy-lift hexacopter for heavy payload," in 2017 International Seminar on Application for Technology of Information and Communication (iSemantic). IEEE, 2017, pp. 242-247.
- R. Cory and R. Tedrake, "Experiments in fixed-wing uav perching," in AIAA Guidance, Navigation and Control Conference and
- Exhibit, 2008, p. 7256. U. Ozdemir, Y. O. Aktas, A. Vuruskan, Y. Dereli, A. F. Tarhan, K. Demirbag, A. Erdem, G. D. Kalaycioglu, I. Ozkol, and G. Inalhan, "Design of a commercial hybrid vtol uav system," Journal of Intelligent & Robotic Systems, vol. 74, no. 1, pp. 371-393, 2014.
- Y. Zeng, J. Lyu, and R. Zhang, "Cellular-connected UAV: Potential, challenges, and promising technologies," IEEE Wireless Communications, vol. 26, no. 1, pp. 120-127, 2018.
- S. Hu, Q. Wu, and X. Wang, "Energy management and trajectory optimization for UAV-enabled legitimate monitoring systems, IEEE Transactions on Wireless Communications, vol. 20, no. 1, pp.
- L. Yang, F. Meng, J. Zhang, M. O. Hasna, and M. Di Renzo, "On the performance of RIS-assisted dual-hop UAV communication systems," IEEE Transactions on Vehicular Technology, vol. 69, no. 9, pp. 10385-10390, 2020.
- [100] G. Geraci, A. Garcia-Rodriguez, L. G. Giordano, D. López-Pérez, and E. Björnson, "Understanding UAV cellular communications: From existing networks to massive mimo," IEEE Access, vol. 6, pp. 67 853-67 865, 2018.
- [101] I. Y. Abualhaol and M. M. Matalgah, "Outage probability analysis in a cooperative UAVs network over Nakagami-m fading channels," in IEEE Vehicular Technology Conference. IEEE, 2006,
- [102] X. Liu, M. Chen, Y. Liu, Y. Chen, S. Cui, and L. Hanzo, "Artificial intelligence aided next-generation networks relying on UAVs,' IEEE Wireless Communications, vol. 28, no. 1, pp. 120–127, 2020.
- [103] L. Gupta, R. Jain, and G. Vaszkun, "Survey of important issues in UAV communication networks," IEEE Communications Surveys & Tutorials, vol. 18, no. 2, pp. 1123–1152, 2015. [104] C. L. Krishna and R. R. Murphy, "A review on cybersecurity
- vulnerabilities for unmanned aerial vehicles," in 2017 IEEE Inter-

- national Symposium on Safety, Security and Rescue Robotics (SSRR). IEEE, 2017, pp. 194-199.
- [105] M. Lu, M. Bagheri, A. P. James, and T. Phung, "Wireless charging techniques for UAVs: A review, reconceptualization, and extension," IEEE Access, vol. 6, pp. 29865–29884, 2018.
- [106] A. Fotouhi, H. Qiang, M. Ding, M. Hassan, L. G. Giordano, A. Garcia-Rodriguez, and J. Yuan, "Survey on UAV cellular communications: Practical aspects, standardization advancements, regulation, and security challenges," *IEEE Communications Surveys Tutorials*, vol. 21, no. 4, pp. 3417–3442, 2019.
- [107] D. Popescu, F. Stoican, G. Stamatescu, O. Chenaru, and L. Ichim, "A survey of collaborative UAV-WSN systems for efficient mon-
- itoring," *Sensors*, vol. 19, no. 21, p. 4690, 2019. [108] Y. Zeng, Q. Wu, and R. Zhang, "Accessing from the sky: A tutorial on uav communications for 5g and beyond," *Proceedings of the IEEE*, vol. 107, no. 12, pp. 2327–2375, 2019.
- [109] S. Hayat, E. Yanmaz, and R. Muzaffar, "Survey on unmanned aerial vehicle networks for civil applications: A communications viewpoint," IEEE Communications Surveys & Tutorials, vol. 18, no. 4, pp. 2624-2661, 2016.
- [110] L. C. F. Aicha Idriss Hentati, "Comprehensive survey of UAVs communication networks," Computer Standards and interfaces, vol. 72, no. 21, p. 103451, 2020.
- [111] W. Khawaja, I. Guvenc, D. W. Matolak, U.-C. Fiebig, and N. Schneckenburger, "A survey of air-to-ground propagation channel modeling for unmanned aerial vehicles," IEEE Communications Surveys & Tutorials, vol. 21, no. 3, pp. 2361-2391, 2019.
- A. A. Khuwaja, Y. Chen, N. Zhao, M.-S. Alouini, and P. Dobbins, "A survey of channel modeling for UAV communications," IEEE Communications Surveys & Tutorials, vol. 20, no. 4, pp. 2804-2821,
- [113] C. Yan, L. Fu, J. Zhang, and J. Wang, "A comprehensive survey on uav communication channel modeling," IEEE Access, vol. 7, pp. 107769-107792, 2019.
- [114] O. S. Oubbati, M. Atiquzzaman, T. A. Ahanger, and A. Ibrahim, "Softwarization of UAV networks: A survey of applications and future trends," IEEE Access, vol. 8, pp. 98 073-98 125, 2020.
- [115] T. Baltrušaitis, C. Ahuja, and L.-P. Morency, "Multimodal ma-chine learning: A survey and taxonomy," *IEEE transactions on* pattern analysis and machine intelligence, vol. 41, no. 2, pp. 423-443,
- [116] T. D. Buskirk, A. Kirchner, A. Eck, and C. S. Signorino, "An introduction to machine learning methods for survey researchers," Survey Practice, vol. 11, no. 1, pp. 1-10, 2018.
- [117] M. S. Mahdavinejad, M. Rezvan, M. Barekatain, P. Adibi, P. Barnaghi, and A. P. Sheth, "Machine learning for internet of things data analysis: A survey," Digital Communications and Networks, vol. 4, no. 3, pp. 161-175, 2018.
- J. Qiu, Q. Wu, G. Ding, Y. Xu, and S. Feng, "A survey of machine learning for big data processing," *EURASIP Journal on Advances in Signal Processing*, vol. 2016, no. 1, pp. 1–16, 2016.
- [119] K. Das and R. N. Behera, "A survey on machine learning: concept, algorithms and applications," *International Journal of* Innovative Research in Computer and Communication Engineering, vol. 5, no. 2, pp. 1301-1309, 2017.
- [120] R. Boutaba, M. A. Salahuddin, N. Limam, S. Ayoubi, N. Shahriar, F. Estrada-Solano, and O. M. Caicedo, "A comprehensive survey on machine learning for networking: evolution, applications and research opportunities," Journal of Internet Services and Applications, vol. 9, no. 1, pp. 1–99, 2018.
- [121] D. Kim, S.-H. Kim, T. Kim, B. B. Kang, M. Lee, W. Park, S. Ku, D. Kim, J. Kwon, H. Lee et al., "Review of machine learning methods in soft robotics," PLoS One, vol. 16, no. 2, p. e0246102,
- [122] K. Li, R. C. Voicu, S. S. Kanhere, W. Ni, and E. Tovar, "Energy efficient legitimate wireless surveillance of uav communications," IEEE Transactions on Vehicular Technology, vol. 68, no. 3, pp. 2283– 2293, 2019.
- [123] X. Wang, D. Li, C. Guo, X. Zhang, S. S. Kanhere, K. Li, and E. Tovar, "Eavesdropping and jamming selection policy for suspicious uavs based on low power consumption over fading channels," Sensors, vol. 19, no. 5, p. 1126, 2019.
- [124] S. Khalid, T. Khalil, and S. Nasreen, "A survey of feature selection and feature extraction techniques in machine learning," in 2014 science and information conference. IEEE, 2014, pp. 372–378.
- S. Dara and P. Tumma, "Feature extraction by using deep learning: A survey," in 2018 Second International Conference on Electron-

- ics, Communication and Aerospace Technology (ICECA). IEEE, 2018, pp. 1795–1801.
- [126] P. S. Bithas, E. T. Michailidis, N. Nomikos, D. Vouyioukas, and A. G. Kanatas, "A survey on machine-learning techniques for UAV-based communications," *Sensors*, vol. 19, no. 23, p. 5170, 2019.
- [127] A. Carrio, C. Sampedro, A. Rodriguez-Ramos, and P. Campoy, "A review of deep learning methods and applications for unmanned aerial vehicles," *Journal of Sensors*, vol. 2017, 2017.
- [128] M.-A. Lahmeri, M. A. Kishk, and M.-S. Alouini, "Artificial intelligence for UAV-enabled wireless networks: A survey," *IEEE Open Journal of the Communications Society*, vol. 2, pp. 1015–1040, 2021.
- [129] U. Challita, A. Ferdowsi, M. Chen, and W. Saad, "Machine learning for wireless connectivity and security of cellular-connected UAVs," *IEEE Wireless Communications*, vol. 26, no. 1, pp. 28–35, 2019.
- [130] S. H. Alsamhi, O. Ma, and M. S. Ansari, "Survey on artificial intelligence based techniques for emerging robotic communication," *Telecommunication Systems*, vol. 72, no. 3, pp. 483–503, 2019.
- [131] Z. Ullah, F. Al-Turjman, U. Moatasim, L. Mostarda, and R. Gagliardi, "Uavs joint optimization problems and machine learning to improve the 5g and beyond communication," Computer Networks, vol. 182, p. 107478, 2020.
- [132] S. Ben Aissa and A. Ben Letaifa, "Uav communications with machine learning: Challenges, applications and open issues," *Arabian Journal for Science and Engineering*, vol. 47, no. 2, pp. 1559– 1579, 2022.
- [133] A. T. Azar, A. Koubaa, N. Ali Mohamed, H. A. Ibrahim, Z. F. Ibrahim, M. Kazim, A. Ammar, B. Benjdira, A. M. Khamis, I. A. Hameed *et al.*, "Drone deep reinforcement learning: A review," *Electronics*, vol. 10, no. 9, p. 999, 2021.
- [134] Y. Zhao, Z. Zheng, and Y. Liu, "Survey on computational-intelligence-based UAV path planning," Knowledge-Based Systems, vol. 158, pp. 54–64, 2018.
- [135] N. C. Luong, D. T. Hoang, S. Gong, D. Niyato, P. Wang, Y.-C. Liang, and D. I. Kim, "Applications of deep reinforcement learning in communications and networking: A survey," *IEEE Communications Surveys & Tutorials*, vol. 21, no. 4, pp. 3133–3174, 2019.
- [136] H. Wang, H. Zhao, J. Zhang, D. Ma, J. Li, and J. Wei, "Survey on unmanned aerial vehicle networks: A cyber physical system perspective," *IEEE Communications Surveys & Tutorials*, vol. 22, no. 2, pp. 1027–1070, 2019.
- [137] R. Shakeri, M. A. Al-Garadi, A. Badawy, A. Mohamed, T. Khattab, A. K. Al-Ali, K. A. Harras, and M. Guizani, "Design challenges of multi-UAV systems in cyber-physical applications: A comprehensive survey and future directions," *IEEE Communications Surveys & Tutorials*, vol. 21, no. 4, pp. 3340–3385, 2019.
- [138] S. M. Hamylton, R. H. Morris, R. C. Carvalho, N. Roder, P. Barlow, K. Mills, and L. Wang, "Evaluating techniques for mapping island vegetation from unmanned aerial vehicle (uav) images: Pixel classification, visual interpretation and machine learning approaches," *International Journal of Applied Earth Observation and Geoinformation*, vol. 89, p. 102085, 2020.
- [139] S. Srivastava, S. Narayan, and S. Mittal, "A survey of deep learning techniques for vehicle detection from uav images," *Journal of Systems Architecture*, vol. 117, p. 102152, 2021.
- [140] Y. Xu, L. Pan, C. Du, J. Li, N. Jing, and J. Wu, "Vision-based UAVs aerial image localization: A survey," in Proceedings of the 2nd ACM SIGSPATIAL International Workshop on AI for Geographic Knowledge Discovery, 2018, pp. 9–18.
- [141] Y. Niu, L. Zhang, H. Zhang, W. Han, and X. Peng, "Estimating above-ground biomass of maize using features derived from UAV-based RGB imagery," *Remote Sensing*, vol. 11, no. 11, p. 1261, 2019.
- [142] M. Zhang, J. Zhou, K. A. Sudduth, and N. R. Kitchen, "Estimation of maize yield and effects of variable-rate nitrogen application using UAV-based RGB imagery," *Biosystems Engineering*, vol. 189, pp. 24–35, 2020.
- [143] C. Finn, P. Abbeel, and S. Levine, "Model-agnostic meta-learning for fast adaptation of deep networks," in *International conference* on machine learning. PMLR, 2017, pp. 1126–1135.
- [144] P. Jiang, S. Song, and G. Huang, "Attention-based metareinforcement learning for tracking control of AUV with timevarying dynamics," *IEEE Transactions on Neural Networks and Learning Systems*, pp. 1–14, 2021.

- [145] B. Yang and M. Liu, "Attack-resilient connectivity game for UAV networks using generative adversarial learning," in *Proceedings* of the 18th International Conference on Autonomous Agents and MultiAgent Systems, 2019, pp. 1743–1751.
- [146] Q. Zhang, A. Ferdowsi, and W. Saad, "Distributed generative adversarial networks for mmWavechannel modeling in wireless UAV networks," arXiv preprint arXiv:2102.10836, 2021.
- [147] E. Ros, R. Carrillo, E. M. Ortigosa, B. Barbour, and R. Agís, "Event-driven simulation scheme for spiking neural networks using lookup tables to characterize neuronal dynamics," *Neural Computation*, vol. 18, no. 12, pp. 2959–2993, 2006.
- [148] W. He, Y. Wu, L. Deng, G. Li, H. Wang, Y. Tian, W. Ding, W. Wang, and Y. Xie, "Comparing SNNs and RNNs on neuromorphic vision datasets: similarities and differences," *Neural Networks*, vol. 132, pp. 108–120, 2020.
- [149] M. N. Reza, I. S. Na, S. W. Baek, and K.-H. Lee, "Rice yield estimation based on k-means clustering with graph-cut segmentation using low-altitude UAV images," *Biosystems Engineering*, vol. 177, pp. 109–121, 2019.
- [150] Q. Zhang, M. Mozaffari, W. Saad, M. Bennis, and M. Debbah, "Machine learning for predictive on-demand deployment of UAVs for wireless communications," in 2018 IEEE Global Communications Conference (GLOBECOM). IEEE, 2018, pp. 1–6.
- [151] Y. Emami, B. Wei, K. Li, W. Ni, and E. Tovar, "Deep Q-Networks for Aerial Data Collection in Multi-UAV-assisted wireless sensor networks," in 2021 International Wireless Communications and Mobile Computing (IWCMC). IEEE, 2021, pp. 669–674.
- [152] K. Li, Y. Emami, W. Ni, E. Tovar, and Z. Han, "Onboard deep deterministic policy gradients for online flight resource allocation of UAVs," *IEEE Networking Letters*, vol. 2, no. 3, pp. 106–110, 2020.
- [153] J. Schulman, F. Wolski, P. Dhariwal, A. Radford, and O. Klimov, "Proximal policy optimization algorithms," arXiv preprint arXiv:1707.06347, 2017.
- [154] N. D. Toan and K. G. Woo, "Mapless navigation with deep reinforcement learning based on the convolutional proximal policy optimization network," in *Proc. BigComp*'21, 2021, pp. 298–301.
- [155] H. v. Hasselt, A. Guez, and D. Silver, "Deep reinforcement learning with double Q-learning," in Proc. 13th AAAI Conf. Artificial Intelligence, ser. AAAI'16. AAAI Press, 2016, p. 2094–2100.
- [156] S. Dankwa and W. Zheng, "Twin-delayed DDPG: A deep reinforcement learning technique to model a continuous movement of an intelligent robot agent," in *Proceedings of the 3rd International Conference on Vision, Image and Signal Processing*, 2019, pp. 1–5.
- [157] C. Yu, A. Velu, E. Vinitsky, J. Gao, Y. Wang, A. Bayen, and Y. Wu, "The surprising effectiveness of ppo in cooperative multi-agent games," *Advances in Neural Information Processing Systems*, vol. 35, pp. 24611–24624, 2022.
- [158] Y. Emami, B. Wei, K. Li, W. Ni, and E. Tovar, "Joint communication scheduling and velocity control in multi-UAV-assisted sensor networks: A deep reinforcement learning approach," *IEEE Trans. Veh. Technol.*, vol. 70, no. 10, pp. 10 986–10 998, 2021.
- [159] S. Wang, T. Lv, W. Ni, N. C. Beaulieu, and Y. J. Guo, "Joint resource management for MC-NOMA: A deep reinforcement learning approach," *IEEE Trans. Wirel. Commun.*, vol. 20, no. 9, pp. 5672–5688, 2021.
- [160] Q. Yang, Y. Liu, Y. Cheng, Y. Kang, T. Chen, and H. Yu, "Federated learning," Synthesis Lectures on Artificial Intelligence and Machine Learning, vol. 13, no. 3, pp. 1–207, 2019.
- [161] Z. Chen, W. Liao, K. Hua, C. Lu, and W. Yu, "Towards asynchronous federated learning for heterogeneous edge-powered internet of things," *Digital Communications and Networks*, vol. 7, no. 3, pp. 317–326, 2021.
- [162] R. Bonatti, R. Madaan, V. Vineet, S. Scherer, and A. Kapoor, "Learning visuomotor policies for aerial navigation using crossmodal representations," in 2020 IEEE/RSJ International Conference on Intelligent Robots and Systems (IROS). IEEE, 2020, pp. 1637– 1644.
- [163] D. Peteiro-Barral and B. Guijarro-Berdiñas, "A survey of methods for distributed machine learning," *Progress in Artificial Intelligence*, vol. 2, no. 1, pp. 1–11, 2013.
- [164] Z. Du, C. Wu, T. Yoshinaga, K.-L. A. Yau, Y. Ji, and J. Li, "Federated learning for vehicular internet of things: Recent advances and open issues," *IEEE Open Journal of the Computer Society*, vol. 1, pp. 45–61, 2020.
- [165] A. M. Elbir, B. Soner, and S. Coleri, "Federated learning in vehicular networks," arXiv preprint arXiv:2006.01412, 2020.

- [166] Y. Qu, S. R. Pokhrel, S. Garg, L. Gao, and Y. Xiang, "A blockchained federated learning framework for cognitive computing in industry 4.0 networks," *IEEE Transactions on Industrial Informatics*, vol. 17, no. 4, pp. 2964–2973, 2020.
- [167] N. Rieke, J. Hancox, W. Li, F. Milletari, H. R. Roth, S. Albarqouni, S. Bakas, M. N. Galtier, B. A. Landman, K. Maier-Hein et al., "The future of digital health with federated learning," NPJ digital medicine, vol. 3, no. 1, pp. 1–7, 2020.
- [168] R. Gozalo-Brizuela and E. C. Garrido-Merchan, "Chatgpt is not all you need. a state of the art review of large generative ai models," arXiv preprint arXiv:2301.04655, 2023.
- [169] S. Vemprala, R. Bonatti, A. Bucker, and A. Kapoor, "Chatgpt for robotics: Design principles and model abilities," *Microsoft Auton. Syst. Robot. Res*, vol. 2, p. 20, 2023.
- [170] S. Biswas, "Prospective role of chat gpt in the military: According to chatgpt," *Qeios*, 2023.
- [171] D. Gunning, M. Stefik, J. Choi, T. Miller, S. Stumpf, and G.-Z. Yang, "Xai—explainable artificial intelligence," *Science robotics*, vol. 4, no. 37, p. eaay7120, 2019.
- [172] E. Hasanpour Zaryabi, L. Moradi, B. Kalantar, N. Ueda, and A. A. Halin, "Unboxing the black box of attention mechanisms in remote sensing big data using xai," *Remote Sensing*, vol. 14, no. 24, p. 6254, 2022.
- [173] S. Z. S. Samuel, V. Kamakshi, N. Lodhi, and N. C. Krishnan, "Evaluation of saliency-based explainability method," arXiv preprint arXiv:2106.12773, 2021.
- [174] A. Barbado, Ó. Corcho, and R. Benjamins, "Rule extraction in unsupervised anomaly detection for model explainability: Application to oneclass svm," Expert Systems with Applications, vol. 189, p. 116100, 2022.
- [175] S. Laenen and L. Bertinetto, "On episodes, prototypical networks, and few-shot learning," Advances in Neural Information Processing Systems, vol. 34, pp. 24581–24592, 2021.
- [176] Z. Sun, X. Liu, X. Bi, X. Nie, and Y. Yin, "Dun: Dual-path temporal matching network for natural language-based vehicle retrieval," in Proceedings of the IEEE/CVF Conference on Computer Vision and Pattern Recognition, 2021, pp. 4061–4067.
- [177] P. Foehn, A. Romero, and D. Scaramuzza, "Time-optimal planning for quadrotor waypoint flight," *Science Robotics*, vol. 6, no. 56, p. eabh1221, 2021.
- [178] T. Ji, Y. Guo, Q. Wang, X. Wang, and P. Li, "Economy: Point clouds-based energy-efficient autonomous navigation for UAVs," IEEE Transactions on Network Science and Engineering, 2021.
- [179] L. Wang, K. Wang, C. Pan, W. Xu, N. Aslam, and L. Hanzo, "Multi-agent deep reinforcement learning-based trajectory planning for multi-UAV assisted mobile edge computing," *IEEE Transactions on Cognitive Communications and Networking*, vol. 7, no. 1, pp. 73–84, 2020.
- [180] K. Li, W. Ni, X. Yuan, A. Noor, and A. Jamalipour, "Deep-graph-based reinforcement learning for joint cruise control and task offloading for aerial edge internet of things (edgeiot)," *IEEE Internet of Things Journal*, vol. 9, no. 21, pp. 21676–21686, 2022.
- [181] J.-H. Son, S. Choi, and J. Cha, "A brief survey of sensors for detect, sense, and avoid operations of small unmanned aerial vehicles," in 2017 17th International Conference on Control, Automation and Systems (ICCAS). IEEE, 2017, pp. 279–282.
- [182] D. B. Mesquita, R. F. dos Santos, D. G. Macharet, M. F. Campos, and E. R. Nascimento, "Fully convolutional siamese autoencoder for change detection in UAV aerial images," *IEEE Geoscience and Remote Sensing Letters*, vol. 17, no. 8, pp. 1455–1459, 2019.
- [183] J. Kwak and Y. Sung, "Autoencoder-based candidate waypoint generation method for autonomous flight of multi-unmanned aerial vehicles," *Advances in Mechanical Engineering*, vol. 11, no. 6, p. 1687814019856772, 2019.
- [184] X. Dai, Y. Zhou, S. Meng, and Q. Wu, "Unsupervised feature fusion combined with neural network applied to UAV attitude estimation," in 2018 IEEE International Conference on Robotics and Biomimetics (ROBIO). IEEE, 2018, pp. 874–879.
- [185] M. Sarkar and D. Ghose, "Sequential learning of movement prediction in dynamic environments using LSTM autoencoder," arXiv preprint arXiv:1810.05394, 2018.
- [186] S. F. Abedin, M. S. Munir, N. H. Tran, Z. Han, and C. S. Hong, "Data freshness and energy-efficient UAV navigation optimization: A deep reinforcement learning approach," *IEEE Transactions* on Intelligent Transportation Systems, 2020.
- [187] N. Wang, Y. Xin, J. Zheng, J. Wang, X. Liu, X. Hou, and Y. Liu, "Priority-oriented trajectory planning for UAV-aided

- time-sensitive IoT networks," in 2020 IEEE International Conference on Communications Workshops (ICC Workshops). IEEE, 2020, pp. 1–7.
- [188] K. Li, W. Ni, E. Tovar, and A. Jamalipour, "Online velocity control and data capture of drones for the internet of things: An onboard deep reinforcement learning approach," *IEEE Vehicular Technology Magazine*, vol. 16, no. 1, pp. 49–56, 2020.
- [189] K. Li, W. Ni, E. Tovar, and M. Guizani, "Joint flight cruise control and data collection in UAV-aided internet of things: An onboard deep reinforcement learning approach," *IEEE Internet of Things Journal*, 2020.
- [190] T. Zhang, J. Lei, Y. Liu, C. Feng, and A. Nallanathan, "Trajectory optimization for UAV emergency communication with limited user equipment energy: A safe-DQN approach," *IEEE Transac*tions on Green Communications and Networking, 2021.
- [191] H. Kurunathan, K. Li, W. Ni, E. Tovar, and F. Dressler, "Deep reinforcement learning for persistent cruise control in UAV-aided data collection," in 2021 IEEE 46th Conference on Local Computer Networks (LCN). IEEE, 2021, pp. 347–350.
- [192] M. Samir, C. Assi, S. Sharafeddine, D. Ebrahimi, and A. Ghrayeb, "Age of information aware trajectory planning of UAVs in intelligent transportation systems: A deep learning approach," *IEEE Transactions on Vehicular Technology*, vol. 69, no. 11, pp. 12382–12395, 2020.
- [193] Z. Wang, T. Zhang, Y. Liu, and W. Xu, "Deep reinforcement learning for caching placement and content delivery in UAV NOMA networks," in 2020 International Conference on Wireless Communications and Signal Processing (WCSP). IEEE, 2020, pp. 406–411.
- [194] H. Peng and X. Shen, "DDPG-based resource management for MEC/UAV-assisted vehicular networks," arXiv preprint arXiv:2009.03721, 2020.
- [195] R. P. Padhy, S. Verma, S. Ahmad, S. K. Choudhury, and P. K. Sa, "Deep neural network for autonomous UAV navigation in indoor corridor environments," *Procedia Computer Science*, vol. 133, pp. 643–650, 2018.
- [196] W. P. Amorim, E. C. Tetila, H. Pistori, and J. P. Papa, "Semi-supervised learning with convolutional neural networks for UAV images automatic recognition," Computers and Electronics in Agriculture, vol. 164, p. 104932, 2019.
- [197] O. Ghorbanzadeh, S. R. Meena, T. Blaschke, and J. Aryal, "UAV-based slope failure detection using deep-learning convolutional neural networks," *Remote Sensing*, vol. 11, no. 17, p. 2046, 2019.
- [198] C. Kyrkou, G. Plastiras, T. Theocharides, S. I. Venieris, and C.-S. Bouganis, "DroNet: efficient convolutional neural network detector for real-time UAV applications," in 2018 Design, Automation & Test in Europe Conference & Exhibition (DATE). IEEE, 2018, pp. 967–972.
- [199] Y. Xu, G. Yu, Y. Wang, X. Wu, and Y. Ma, "Car detection from low-altitude UAV imagery with the faster R-CNN," Journal of Advanced Transportation, vol. 2017, 2017.
- [200] K. Xiao, J. Zhao, Y. He, and S. Yu, "Trajectory prediction of UAV in smart city using recurrent neural networks," in ICC 2019-2019 IEEE International Conference on Communications (ICC). IEEE, 2019, pp. 1–6.
- [201] B. Pugach, B. Beallo, D. Bement, S. McGough, N. Miller, J. Morgan, L. Rodriguez, K. Winterer, T. Sherman, S. Bhandari et al., "Nonlinear controller for a UAV using echo state network," in 2017 International Conference on Unmanned Aircraft Systems (ICUAS). IEEE, 2017, pp. 124–132.
- [202] K. Lei, B. Zhang, Y. Li, M. Yang, and Y. Shen, "Time-driven feature-aware jointly deep reinforcement learning for financial signal representation and algorithmic trading," Expert Systems with Applications, vol. 140, p. 112872, 2020.
- [203] B. Wang, Z. Wang, L. Liu, D. Liu, and X. Peng, "Data-driven anomaly detection for UAV sensor data based on deep learning prediction model," in 2019 Prognostics and System Health Management Conference (PHM-Paris). IEEE, 2019, pp. 286–290.
- [204] M. Rahnemoonfar, R. Murphy, M. V. Miquel, D. Dobbs, and A. Adams, "Flooded area detection from UAV images based on densely connected recurrent neural networks," in *IGARSS* 2018 IEEE International Geoscience and Remote Sensing Symposium. IEEE, 2018, pp. 1788–1791.
- [205] Y. A. Gunchenko et al., "Using UAV for unmanned agricultural harvesting equipment route planning and harvest volume measuring," in 2017 IEEE 4th International Conference Actual Problems

- of Unmanned Aerial Vehicles Developments (APUAVD). IEEE, 2017, pp. 262–265.
- [206] V. Annepu and A. Rajesh, "An unmanned aerial vehicle-aided node localization using an efficient multilayer perceptron neural network in wireless sensor networks," Neural Computing and Applications, vol. 32, no. 15, pp. 11651–11663, 2020.
- [207] S. S. Mansouri, P. Karvelis, G. Georgoulas, and G. Nikolakopoulos, "Remaining useful battery life prediction for UAVs based on machine learning," *IFAC-PapersOnLine*, vol. 50, no. 1, pp. 4727–4732, 2017.
- [208] J. Gomez-Avila, C. Villaseñor, J. Hernandez-Barragan, N. Arana-Daniel, A. Alanis, and C. Lopez-Franco, "Neural PD controller for an unmanned aerial vehicle trained with extended Kalman filter," Algorithms, vol. 13, p. 40, 02 2020.
- [209] J. Hernandez-Barragan, J. D. Rios, J. Gomez-Avila, N. Arana-Daniel, C. Lopez-Franco, and A. Alanis, "Adaptive neural PD controllers for mobile manipulator trajectory tracking," *PeerJ Comput Sci.*, vol. 7, p. e393, 2021.
- [210] M. Rahnemoonfar, T. Chowdhury, A. Sarkar, D. Varshney, M. Yari, and R. R. Murphy, "FloodNet: A high resolution aerial imagery dataset for post flood scene understanding," *IEEE Ac*cess, vol. 9, pp. 89 644–89 654, 2021.
- [211] L. Salt, D. Howard, G. Indiveri, and Y. Sandamirskaya, "Parameter optimization and learning in a spiking neural network for UAV obstacle avoidance targeting neuromorphic processors," *IEEE Transactions on Neural Networks and Learning Systems*, vol. 31, no. 9, pp. 3305–3318, 2019.
- [212] L. Salt, G. Indiveri, and Y. Sandamirskaya, "Obstacle avoidance with LGMD neuron: towards a neuromorphic UAV implementation," in 2017 IEEE International Symposium on Circuits and Systems (ISCAS). IEEE, 2017, pp. 1–4.
- [213] R. Stagsted, A. Vitale, J. Binz, L. Bonde Larsen, Y. Sandamirskaya et al., "Towards neuromorphic control: A spiking neural network based PID controller for UAV," in *Robotics: Science and Systems Conference*. RSS, 2020.
- [214] H. Qiu, M. Garratt, D. Howard, and S. Anavatti, "Evolving spiking neurocontrollers for UAVs," in 2020 IEEE Symposium Series on Computational Intelligence (SSCI). IEEE, 2020, pp. 1928– 1935.
- [215] S. Becker, R. Hug, W. Hübner, M. Arens, and B. T. Morris, "Generating synthetic training data for deep learning-based UAV trajectory prediction," arXiv preprint arXiv:2107.00422, 2021.
- [216] R. Wang, X. Xiao, B. Guo, Q. Qin, and R. Chen, "An effective image denoising method for UAV images via improved generative adversarial networks," Sensors, vol. 18, no. 7, p. 1985, 2018.
- [217] H. Kerdegari, M. Razaak, V. Argyriou, and P. Remagnino, "Smart monitoring of crops using generative adversarial networks," in *International Conference on Computer Analysis of Images and Pat*terns. Springer, 2019, pp. 554–563.
- [218] M. N. Reza, I. S. Na, S. W. Baek, and K.-H. Lee, "Rice yield estimation based on K-means clustering with graph-cut segmentation using low-altitude UAV images," *Biosystems engineering*, vol. 177, pp. 109–121, 2019.
- [219] Z. Lu, K. Zhang, J. He, and Y. Niu, "Applying k-means clustering and genetic algorithm for solving mtsp," in *International Confer*ence on Bio-Inspired Computing: Theories and Applications. Springer, 2016, pp. 278–284.
- [220] H. Huang and A. V. Savkin, "An algorithm of reactive collision free 3-D deployment of networked unmanned aerial vehicles for surveillance and monitoring," *IEEE Transactions on Industrial Informatics*, vol. 16, no. 1, pp. 132–140, 2019.
- [221] T. F. Villa, F. Salimi, K. Morton, L. Morawska, and F. Gonzalez, "Development and validation of a UAV based system for air pollution measurements," Sensors, vol. 16, no. 12, p. 2202, 2016.
- [222] H. Niu, D. Wang, and Y. Chen, "Estimating crop coefficients using linear and deep stochastic configuration networks models and UAV-based normalized difference vegetation index (NDVI)," in 2020 International Conference on Unmanned Aircraft Systems (ICUAS). IEEE, 2020, pp. 1485–1490.
- [223] Y. Kageyama, J. Takahashi, M. Nishida, B. Kobori, and D. Nagamoto, "Analysis of water quality in miharu dam reservoir, Japan, using UAV data," *IEEJ Transactions on Electrical and Electronic Engineering*, vol. 11, pp. S183–S185, 2016.
- [224] P. Yao, W. Honglun, and H. Ji, "Gaussian mixture model and receding horizon control for multiple UAV search in complex environment," Nonlinear Dynamics, vol. 88, 04 2017.

- [225] L. Lin and M. A. Goodrich, "Hierarchical heuristic search using a Gaussian mixture model for UAV coverage planning," *IEEE Transactions on Cybernetics*, vol. 44, no. 12, pp. 2532–2544, 2014.
- [226] J. Mok, Y. Lee, S. Ko, I. Choi, and H. S. Choi, "Gaussian-mixture based potential field approach for UAV collision avoidance," in 2017 56th Annual Conference of the Society of Instrument and Control Engineers of Japan (SICE), 2017, pp. 1316–1319.
- [227] S.-J. Qiao, K. Jin, N. Han, C. Tang, and Gesangduoji, "Trajectory prediction algorithm based on Gaussian mixture model," Ruan Jian Xue Bao/Journal of Software, vol. 26, pp. 1048–1063, 05 2015.
- [228] V. Annepu, R. A, and K. Bagadi, "Radial basis function-based node localization for unmanned aerial vehicle-assisted 5G wireless sensor networks," Neural Computing and Applications, 03 2021.
- [229] Y.-H. Xu, X. Liu, W. Zhou, and G. Yu, "Generative adversarial LSTM networks learning for resource allocation in UAV-served M2M communications," *IEEE Wireless Communications Letters*, 2021.
- [230] H. Huang and A. V. Savkin, "Navigating UAVs for optimal monitoring of groups of moving pedestrians or vehicles," *IEEE Transactions on Vehicular Technology*, vol. 70, no. 4, pp. 3891–3896, 2021.
- [231] X. Yue and W. Zhang, "UAV path planning based on k-means algorithm and simulated annealing algorithm," in 2018 37th Chinese Control Conference (CCC). IEEE, 2018, pp. 2290–2295.
- [232] A. V. Savkin and H. Huang, "Deployment of unmanned aerial vehicle base stations for optimal quality of coverage," *IEEE Wireless Communications Letters*, vol. 8, no. 1, pp. 321–324, 2018.
- [233] A. Ferdowsi, M. A. Abd-Elmagid, W. Saad, and H. S. Dhillon, "Neural combinatorial deep reinforcement learning for ageoptimal joint trajectory and scheduling design in UAV-assisted networks," *IEEE Journal on Selected Areas in Communications*, vol. 39, no. 5, pp. 1250–1265, 2021.
- [234] S. Luo, J. Liu, S. Chen, J. Chen, and J. Guo, "Intelligent joint trajectory design and resource allocation in UAV-based data harvesting system," in 2020 IEEE 16th International Conference on Control & Automation (ICCA). IEEE, 2020, pp. 1378–1383.
- [235] K. Li, W. Ni, E. Tovar, and A. Jamalipour, "On-board deep Q-network for UAV-assisted online power transfer and data collection," *IEEE Transactions on Vehicular Technology*, vol. 68, no. 12, pp. 12 215–12 226, 2019.
- [236] A. Koushik, F. Hu, and S. Kumar, "Deep Q-learning-based node positioning for throughput-optimal communications in dynamic UAV swarm network," *IEEE Transactions on Cognitive Communi*cations and Networking, vol. 5, no. 3, pp. 554–566, 2019.
- [237] C. H. Liu, Z. Chen, J. Tang, J. Xu, and C. Piao, "Energy-efficient UAV control for effective and fair communication coverage: A deep reinforcement learning approach," *IEEE Journal on Selected Areas in Communications*, vol. 36, no. 9, pp. 2059–2070, 2018.
- [238] W. Liu, P. Si, E. Sun, M. Li, C. Fang, and Y. Zhang, "Green mobility management in UAV-assisted IoT based on dueling DQN," in ICC 2019-2019 IEEE International Conference on Communications (ICC). IEEE, 2019, pp. 1–6.
- [239] Q. Zhang, J. Miao, Z. Zhang, F. R. Yu, F. Fu, and T. Wu, "Energy-efficient video streaming in UAV-enabled wireless networks: A safe-DQN approach," in GLOBECOM 2020-2020 IEEE Global Communications Conference. IEEE, 2020, pp. 1–7.
- [240] R. Zhao, J. Xia, Z. Zhao, S. Lai, L. Fan, and D. Li, "Green MEC networks design under UAV attack: A deep reinforcement learning approach," *IEEE Transactions on Green Communications* and Networking, 2021.
- [241] C. Wu, S. Shi, S. Gu, L. Zhang, and X. Gu, "Deep reinforcement learning-based content placement and trajectory design in urban cache-enabled UAV networks," Wireless Communications and Mobile Computing, vol. 2020, 2020.
- [242] Q. Liu, L. Shi, L. Sun, J. Li, M. Ding, and F. Shu, "Path planning for UAV-mounted mobile edge computing with deep reinforcement learning," *IEEE Transactions on Vehicular Technology*, vol. 69, no. 5, pp. 5723–5728, 2020.
- [243] J. Shi, L. Zhao, X. Wang, W. Zhao, A. Hawbani, and M. Huang, "A novel deep Q-learning-based air-assisted vehicular caching scheme for safe autonomous driving," *IEEE Transactions on Intel*ligent Transportation Systems, 2020.
- [244] S. Jeong, J. Bito, and M. M. Tentzeris, "Design of a novel wireless power system using machine learning techniques for drone applications," in Wireless Power Transfer Conference (WPTC). IEEE, 2017, pp. 1–4.

- [245] K. Li, W. Ni, E. Tovar, and M. Guizani, "Deep reinforcement learning for real-time trajectory planning in UAV networks," in *International Wireless Communications and Mobile Computing* (IWCMC). IEEE, 2020, pp. 958–963.
- [246] Y. Kawamoto, H. Takagi, H. Nishiyama, and N. Kato, "Efficient resource allocation utilizing Q-learning in multiple UA communications," *IEEE Transactions on Network Science and Engineering*, vol. 6, no. 3, pp. 293–302, 2019.
- [247] C. Wang, C. Yan, X. Xiang, and H. Zhou, "A continuous actorcritic reinforcement learning approach to flocking with fixedwing UAVs," in Asian Conference on Machine Learning. PMLR, 2019, pp. 64–79.
- [248] A. Rodriguez-Ramos, C. Sampedro, H. Bavle, P. De La Puente, and P. Campoy, "A deep reinforcement learning strategy for UAV autonomous landing on a moving platform," *Journal of Intelligent & Robotic Systems*, vol. 93, no. 1-2, pp. 351–366, 2019.
- [249] Q. Yang, Y. Zhu, J. Zhang, S. Qiao, and J. Liu, "UAV air combat autonomous maneuver decision based on DDPG algorithm," in 2019 IEEE 15th International Conference on Control and Automation (ICCA). IEEE, 2019, pp. 37–42.
- [250] R. Ding, F. Gao, and X. S. Shen, "3D UAV trajectory design and frequency band allocation for energy-efficient and fair communication: A deep reinforcement learning approach," *IEEE Trans*actions on Wireless Communications, vol. 19, no. 12, pp. 7796–7809, 2020.
- [251] S. Hu, X. Yuan, W. Ni, X. Wang, and A. Jamalipour, "RIS-assisted jamming rejection and path planning for UAV-borne IoT platform: A new deep reinforcement learning framework," IEEE Internet of Things Journal, pp. 1–1, 2023.
- [252] X. Yuan, S. Hu, W. Ni, X. Wang, and A. Jamalipour, "Deep reinforcement learning-driven reconfigurable intelligent surfaceassisted radio surveillance with fixed-wing UAV," *IEEE Transac*tions on Information Forensics and Security, pp. 1–15, Early access, Jul. 2023.
- [253] S. Hu, X. Yuan, W. Ni, X. Wang, and A. Jamalipour, "Visual camouflage and online trajectory planning for unmanned aerial vehicle-based disguised video surveillance: Recent advances and a case study," *IEEE Vehicular Technology Magazine*, pp. 2–11, 2023.
- [254] M. Sun, X. Xu, X. Qin, and P. Zhang, "AoI-energy-aware UAV-assisted data collection for IoT networks: A deep reinforcement learning method," *IEEE Internet of Things Journal*, 2021.
- [255] K. Li, W. Ni, Y. Emami, and F. Dressler, "Data-driven flight control of internet-of-drones for sensor data aggregation using multi-agent deep reinforcement learning," *IEEE Wireless Commu*nications, vol. 29, no. 4, pp. 18–23, 2022.
- [256] M. Samir, C. Assi, S. Sharafeddine, and A. Ghrayeb, "Online altitude control and scheduling policy for minimizing AoI in UAV-assisted IoT wireless networks," *IEEE Transactions on Mobile Computing*, 2020.
- [257] C. H. Liu, X. Ma, X. Gao, and J. Tang, "Distributed energy-efficient multi-UAV navigation for long-term communication coverage by deep reinforcement learning," *IEEE Transactions on Mobile Computing*, vol. 19, no. 6, pp. 1274–1285, 2019.
- [258] A. Gao, Q. Wang, K. Chen, and W. Liang, "Multi-UAV assisted offloading optimization: A game combined reinforcement learning approach," *IEEE Communications Letters*, 2021.
- [259] Y. Lin, M. Wang, X. Zhou, G. Ding, and S. Mao, "Dynamic spectrum interaction of UAV flight formation communication with priority: A deep reinforcement learning approach," *IEEE Transactions on Cognitive Communications and Networking*, vol. 6, no. 3, pp. 892–903, 2020.
- [260] Y. Gao, L. Xiao, F. Wu, D. Yang, and Z. Sun, "Cellular-connected UAV trajectory design with connectivity constraint: A deep reinforcement learning approach," *IEEE Transactions on Green Communications and Networking*, vol. 5, no. 3, pp. 1369–1380, 2021.
- [261] Y. Zeng, X. Xu, S. Jin, and R. Zhang, "Simultaneous navigation and radio mapping for cellular-connected UAV with deep reinforcement learning," *IEEE Transactions on Wireless Communica*tions, vol. 20, no. 7, pp. 4205–4220, 2021.
- [262] F. Wu, H. Zhang, J. Wu, and L. Song, "Cellular UAV-to-device communications: Trajectory design and mode selection by multi-agent deep reinforcement learning," *IEEE Trans. Commun.*, vol. 68, no. 7, pp. 4175–4189, 2020. [Online]. Available: https://doi.org/10.1109/TCOMM.2020.2986289
- [263] S. Koulali, E. Sabir, T. Taleb, and M. Azizi, "A green strategic activity scheduling for UAV networks: A sub-modular game

- perspective," IEEE Communications Magazine, vol. 54, pp. 58-64, 2016.
- [264] Y. Zhang, Z. Mou, F. Gao, J. Jiang, R. Ding, and Z. Han, "UAV-enabled secure communications by multi-agent deep reinforcement learning," *IEEE Transactions on Vehicular Technology*, vol. 69, no. 10, pp. 11599–11611, 2020.
- [265] Y. Zhang, Z. Zhuang, F. Gao, J. Wang, and Z. Han, "Multi-agent deep reinforcement learning for secure UAV communications," in 2020 IEEE Wireless Communications and Networking Conference (WCNC), 2020, pp. 1–5.
- [266] H. Peng and X. Shen, "Multi-agent reinforcement learning based resource management in MEC-and UAV-Assisted vehicular networks," *IEEE Journal on Selected Areas in Communications*, vol. 39, no. 1, pp. 131–141, 2020.
- [267] G.-T. Tu and J.-G. Juang, "UAV path planning and obstacle avoidance based on reinforcement learning in 3d environments," in *Actuators*, vol. 12, no. 2. MDPI, 2023, p. 57.
- [268] F. Frattolillo, D. Brunori, and L. Iocchi, "Scalable and cooperative deep reinforcement learning approaches for multi-UAV systems: A systematic review," *Drones*, vol. 7, no. 4, p. 236, 2023.
- [269] S. Tian, Y. Li, X. Zhang, L. Zheng, L. Cheng, W. She, and W. Xie, "Fast UAV path planning in urban environments based on threestep experience buffer sampling DDPG," *Digital Communications and Networks*, 2023.
- [270] S. Basak, S. Rajendran, S. Pollin, and B. Scheers, "Autoencoder based framework for drone rf signal classification and novelty detection," in 2023 25th International Conference on Advanced Communication Technology (ICACT). IEEE, 2023, pp. 218–225.
- [271] Y. Nagasree, C. Rupa, P. Akshitha, G. Srivastava, T. R. Gadekallu, and K. Lakshmanna, "Preserving privacy of classified authentic satellite lane imagery using proxy re-encryption and UAV technologies," *Drones*, vol. 7, no. 1, p. 53, 2023.
- [272] W. Wang, O. Abbasi, H. Yanikomeroglu, C. Liang, L. Tang, and Q. Chen, "A vhetnet-enabled asynchronous federated learningbased anomaly detection framework for ubiquitous iot," arXiv preprint arXiv:2303.02948, 2023.
- [273] H. Wu, F. Lyu, C. Zhou, J. Chen, L. Wang, and X. Shen, "Optimal UAV caching and trajectory in aerial-assisted vehicular networks: A learning-based approach," *IEEE Journal on Selected Areas in Communications*, vol. 38, no. 12, pp. 2783–2797, 2020.
- [274] W. Gu, K. P. Valavanis, M. J. Rutherford, and A. Rizzo, "A survey of artificial neural networks with model-based control techniques for flight control of unmanned aerial vehicles," in 2019 International Conference on Unmanned Aircraft Systems (ICUAS). IEEE, 2019, pp. 362–371.
- [275] R. San Martin, A. Barrientos, P. Gutierrez, and J. del Cerro, "Unmanned aerial vehicle (UAV) modelling based on supervised neural networks," in *Proceedings 2006 IEEE International Confer*ence on Robotics and Automation, 2006. ICRA 2006. IEEE, 2006, pp. 2497–2502.
- [276] N. Mohajerin and S. L. Waslander, "Modular deep recurrent neural network: Application to quadrotors," in 2014 IEEE International Conference on Systems, Man, and Cybernetics (SMC). IEEE, 2014, pp. 1374–1379.
- [277] Y. Bengio, P. Simard, and P. Frasconi, "Learning long-term dependencies with gradient descent is difficult," *IEEE Transactions* on Neural Networks, vol. 5, no. 2, pp. 157–166, 1994.
- [278] C.-M. Lin, C.-F. Tai, and C.-C. Chung, "Intelligent control system design for UAV using a recurrent wavelet neural network," Neural Computing and Applications, vol. 24, no. 2, pp. 487–496, 2014
- [279] J. Fei and C. Lu, "Adaptive sliding mode control of dynamic systems using double loop recurrent neural network structure," IEEE Transactions on Neural Networks and Learning Systems, vol. 29, no. 4, pp. 1275–1286, 2017.
- [280] O. Dadian, S. Bhandari, and A. Raheja, "A recurrent neural network for nonlinear control of a fixed-wing UAV," in 2016 American Control Conference (ACC). IEEE, 2016, pp. 1341–1346.
- [281] K. Kelchtermans and T. Tuytelaars, "How hard is it to cross the room? training (recurrent) neural networks to steer a UAV," arXiv preprint arXiv:1702.07600, 2017.
- [282] Y.-a. Hu, B. Zuo, and X. Li, "The application of an annealing recurrent neural network for extremum seeking algorithm to optimize UAV tight formation flight," in *The Proceedings of the Multiconference on" Computational Engineering in Systems Applications"*, vol. 1. IEEE, 2006, pp. 613–620.

- [283] Y.-H. Tsai, "Vision-based collision avoidance for unmanned aerial vehicles by recurrent neural networks," *International Journal of Computer and Information Engineering*, vol. 13, no. 4, pp. 196–200, 2019.
- [284] J. Gomez-Avila, "Adaptive PID controller using a multilayer perceptron trained with the extended Kalman filter for an unmanned aerial vehicle," in Artificial Neural Networks for Engineering Applications. Academic Press, 2019, ch. 5, pp. 55–63.
- [285] S. Bhandari and N. D. Patel, "Nonlinear adaptive control of a fixed-wing UAV using multilayer perceptrons," in AIAA Guidance, Navigation, and Control Conference, 2017.
- [286] R. Bischoff, U. Huggenberger, and E. Prassler, "KUKA youBot a mobile manipulator for research and education," in 2011 IEEE International Conference on Robotics and Automation, 2011, pp. 1–4.
- [287] P. Cao, X. Hu, and G. Zhang, "Interface research and flight control based on FlightGear," in 2017 12th IEEE Conference on Industrial Electronics and Applications (ICIEA), 2017, pp. 397–402.
- [288] P. Kirkland, G. Di Caterina, J. Soraghan, Y. Andreopoulos, and G. Matich, "UAV detection: a STDP trained deep convolutional spiking neural network retina-neuromorphic approach," in *Inter*national Conference on Artificial Neural Networks. Springer, 2019, pp. 724–736.
- [289] F. Zhao, Y. Zeng, and B. Xu, "A brain-inspired decision-making spiking neural network and its application in unmanned aerial vehicle," *Frontiers in Neurorobotics*, vol. 12, p. 56, 2018.
- [290] J. Zhao, X. Ma, Q. Fu, C. Hu, and S. Yue, "An LGMD based competitive collision avoidance strategy for UAV," in *IFIP Inter*national Conference on Artificial Intelligence Applications and Innovations. Springer, 2019, pp. 80–91.
- [291] M. Chen, W. Saad, and C. Yin, "Liquid state machine learning for resource and cache management in LTE-U unmanned aerial vehicle (UAV) networks," *IEEE Transactions on Wireless Communi*cations, vol. 18, no. 3, pp. 1504–1517, 2019.
- [292] ——, "Liquid state machine learning for resource allocation in a network of cache-enabled LTE-U UAVs," in GLOBECOM 2017-2017 IEEE Global Communications Conference. IEEE, 2017, pp. 1–6.
- [293] A. Heidari, N. Jafari Navimipour, M. Unal, and G. Zhang, "Machine learning applications in internet-of-drones: Systematic review, recent deployments, and open issues," ACM Computing Surveys, vol. 55, no. 12, pp. 1–45, 2023.
- [294] X. Yu and T. Wu, "Simulation of unsteady flow around bluff bodies using knowledge-enhanced convolutional neural network," *Journal of Wind Engineering and Industrial Aerodynamics*, vol. 236, p. 105405, 2023.
- [295] F. Paredes-Vallés, J. Hagenaars, J. Dupeyroux, S. Stroobants, Y. Xu, and G. de Croon, "Fully neuromorphic vision and control for autonomous drone flight," arXiv preprint arXiv:2303.08778, 2023.
- [296] K. Li, W. Ni, A. Noor, and M. Guizani, "Employing intelligent aerial data aggregators for the internet of things: Challenges and solutions," *IEEE Internet of Things Magazine*, vol. 5, no. 1, pp. 136– 141, 2022.
- [297] M. La Salandra, R. Colacicco, P. Dellino, and D. Capolongo, "An effective approach for automatic river features extraction using high-resolution UAV imagery," *Drones*, vol. 7, no. 2, p. 70, 2023.
- [298] M. Giordani and M. Zorzi, "Non-terrestrial networks in the 6G era: Challenges and opportunities," *IEEE Network*, vol. 35, no. 2, pp. 244–251, 2020.
- [299] A. Bewley, Z. Ge, L. Ott, F. Ramos, and B. Upcroft, "Simple online and realtime tracking," in 2016 IEEE international conference on image processing (ICIP). IEEE, 2016, pp. 3464–3468.
- [300] Y. Xie, Z. Li, J. Qi, K. Zhang, B. Zhang, and F. Qi, "Optimal video communication strategy for intelligent video analysis in unmanned aerial vehicle applications," *Chinese Journal of Aeronautics*, vol. 33, pp. 2921–2929, 2020.
- [301] M. B. Bejiga, A. Zeggada, A. Nouffidj, and F. Melgani, "A convolutional neural network approach for assisting avalanche search and rescue operations with UAV imagery," *Remote Sensing*, vol. 9, no. 2, p. 100, 2017.
- [302] W. Zhang, A. K. Liljedahl, M. Kanevskiy, H. E. Epstein, B. M. Jones, M. T. Jorgenson, and K. Kent, "Transferability of the deep learning mask R-CNN model for automated mapping of ice-wedge polygons in high-resolution satellite and UAV images," *Remote Sensing*, vol. 12, no. 7, p. 1085, 2020.
- [303] P. Sermanet, D. Eigen, X. Zhang, M. Mathieu, R. Fergus, and Y. LeCun, "Overfeat: Integrated recognition, localization

- and detection using convolutional networks," arXiv preprint arXiv:1312.6229, 2013.
- [304] N. Attari, F. Ofli, M. Awad, J. Lucas, and S. Chawla, "Nazr-CNN: Fine-grained classification of UAV imagery for damage assessment," in 2017 IEEE International Conference on Data Science and Advanced Analytics (DSAA). IEEE, 2017, pp. 50–59.
- [305] R. Girshick, J. Donahue, T. Darrell, and J. Malik, "Rich feature hierarchies for accurate object detection and semantic segmentation," in *Proceedings of the IEEE conference on computer vision and* pattern recognition, 2014, pp. 580–587.
- [306] G. Zamanakos, A. Seewald, H. S. Midtiby, and U. P. Schultz, "Energy-aware design of vision-based autonomous tracking and landing of a UAV," in 2020 Fourth IEEE International Conference on Robotic Computing (IRC). IEEE, 2020, pp. 294–297.
- [307] Y. Xi, W. Jia, J. Zheng, X. Fan, Y. Xie, J. Ren, and X. He, "DRL-GAN: Dual-stream representation learning GAN for lowresolution image classification in UAV applications," *IEEE Journal* of Selected Topics in Applied Earth Observations and Remote Sensing, vol. 14, pp. 1705–1716, 2020.
- [308] Q. Hu, C. Wu, Y. Wu, and N. Xiong, "UAV image high fidelity compression algorithm based on generative adversarial networks under complex disaster conditions," *IEEE Access*, vol. 7, pp. 91 980–91 991, 2019.
- [309] S. Wen, N. Shen, J. Zhang, Y. Lan, J. Han, X. Yin, Q. Zhang, and Y. Ge, "Single-rotor UAV flow field simulation using generative adversarial networks," Computers and Electronics in Agriculture, vol. 167, p. 105004, 2019.
- [310] D. Costea, A. Marcu, E. Slusanschi, and M. Leordeanu, "Creating roadmaps in aerial images with generative adversarial networks and smoothing-based optimization," in *Proceedings of the IEEE International Conference on Computer Vision Workshops*, 2017, pp. 2100–2109
- [311] M. P. B. Pacot and N. Marcos, "Cloud removal from aerial images using generative adversarial network with simple image enhancement," in *Proceedings of the 2020 3rd International Conference on Image and Graphics Processing*, 2020, pp. 77–81.
- [312] A. Shashank, V. Sajithvariyar, V. Sowmya, K. Soman, R. Sivanpillai, and G. Brown, "Identifying epiphytes in drones photos with a conditional generative adversarial network (C-GAN)," The International Archives of Photogrammetry, Remote Sensing and Spatial Information Sciences, vol. 44, pp. 99–104, 2020.
- [313] S. Li, W. Ni, C.-K. Sung, and M. Hedley, "Recent advances on cooperative wireless localization and their application in inhomogeneous propagation environments," *Comput. Networks*, vol. 142, pp. 253–271, 2018.
- [314] Q. Zhang, A. Ferdowsi, W. Saad, and M. Bennis, "Distributed conditional generative adversarial networks (GANs) for datadriven millimeter wave communications in UAV networks," arXiv preprint arXiv:2102.01751, 2021.
- [315] S. Chavhan et al., "Shift to 6g: Exploration on trends, vision, requirements, technologies, research, and standardization efforts," Sustainable Energy Technologies and Assessments, vol. 54, p. 102666, 2022.
- [316] N. Guptha M, Y. Guruprasad, Y. Teekaraman, R. Kuppusamy, and A. R. Thelkar, "Generative adversarial networks for unmanned aerial vehicle object detection with fusion technology," *Journal of Advanced Transportation*, vol. 2022, 2022.
- [317] Y. Xiao, J. Zhang, W. Chen, Y. Wang, J. You, and Q. Wang, "SR-DeblurUGAN: An end-to-end super-resolution and deblurring model with high performance," *Drones*, vol. 6, no. 7, p. 162, 2022.
- [318] S. Ai, J. Song, G. Cai, and K. Zhao, "Active fault-tolerant control for quadrotor UAV against sensor fault diagnosed by the auto sequential random forest," *Aerospace*, vol. 9, no. 9, p. 518, 2022.
- [319] J. Bendig, K. Yu, H. Aasen, A. Bolten, S. Bennertz, J. Broscheit, M. L. Gnyp, and G. Bareth, "Combining UAV-based plant height from crop surface models, visible, and near infrared vegetation indices for biomass monitoring in barley," *International Journal of Applied Earth Observation and Geoinformation*, vol. 39, pp. 79–87, 2015.
- [320] R. Jing, Z. Gong, W. Zhao, R. Pu, and L. Deng, "Above-bottom biomass retrieval of aquatic plants with regression models and SfM data acquired by a UAV platform – a case study in wild duck lake wetland, Beijing, China," ISPRS Journal of Photogrammetry and Remote Sensing, vol. 134, pp. 122–134, 2017.
- [321] J. S. Kim, D. Baek, I. W. Seo, and J. Shin, "Retrieving shallow stream bathymetry from UAV-assisted RGB imagery using a

- geospatial regression method," *Geomorphology*, vol. 341, pp. 102–114, 2019.
- [322] J. Hu, J. Peng, Y. Zhou, D. Xu, R. Zhao, Q. Jiang, T. Fu, F. Wang, and Z. Shi, "Quantitative estimation of soil salinity using UAV-borne hyperspectral and satellite multispectral images," *Remote Sensing*, vol. 11, no. 7, p. 736, 2019.
- [323] L. Lin and M. A. Goodrich, "Hierarchical heuristic search using a Gaussian mixture model for uav coverage planning," *IEEE Transactions on Cybernetics*, vol. 44, no. 12, pp. 2532–2544, 2014.
- [324] J. Xia, Y. Wang, P. Dong, S. He, F. Zhao, and G. Luan, "Object-oriented canopy gap extraction from UAV images based on edge enhancement," *Remote Sensing*, vol. 14, no. 19, p. 4762, 2022.
- [325] S. C. Kakarla, L. Costa, Y. Ampatzidis, and Z. Zhang, "Applications of UAVs and machine learning in agriculture," in *Unmanned Aerial Systems in Precision Agriculture: Technological Progresses and Applications*. Springer, 2022, pp. 1–19.
- [326] C. Zhu, J. Ding, Z. Zhang, J. Wang, Z. Wang, X. Chen, and J. Wang, "Spad monitoring of saline vegetation based on Gaussian mixture model and UAV hyperspectral image feature classification," Computers and Electronics in Agriculture, vol. 200, p. 107236, 2022.
- [327] G. Fujii, K. Hamada, F. Ishikawa, S. Masuda, M. Matsuya, T. Myojin, Y. Nishi, H. Ogawa, T. Toku, S. Tokumoto, K. Tsuchiya, and Y. Ujita, "Guidelines for quality assurance of machine learning-based artificial intelligence," *International Journal of Software Engineering and Knowledge Engineering*, vol. 30, no. 11n12, pp. 1589–1606, 2020.
- [328] N. Dilshad, J. Hwang, J. Song, and N. Sung, "Applications and challenges in video surveillance via drone: A brief survey," in 2020 International Conference on Information and Communication Technology Convergence (ICTC), 2020, pp. 728–732.
- [329] P. Mittal, R. Singh, and A. Sharma, "Deep learning-based object detection in low-altitude UAV datasets: A survey," *Image and Vision Computing*, vol. 104, p. 104046, 2020.
- [330] Y. Sun, S. Yi, F. Hou, D. Luo, J. Hu, and Z. Zhou, "Quantifying the dynamics of livestock distribution by unmanned aerial vehicles (UAVs): A case study of yak grazing at the household scale," Rangeland Ecology & Management, vol. 73, no. 5, pp. 642–648, 2020.
- [331] Y.-J. Zheng, Y.-C. Du, Z.-L. Su, H.-F. Ling, M.-X. Zhang, and S.-Y. Chen, "Evolutionary human-UAV cooperation for transmission network restoration," *IEEE Transactions on Industrial Informatics*, vol. 17, no. 3, pp. 1648–1657, 2021.
- [332] E. Kakaletsis, C. Symeonidis, M. Tzelepi, I. Mademlis, A. Tefas, N. Nikolaidis, and I. Pitas, "Computer vision for autonomous UAV flight safety: An overview and a vision-based safe landing pipeline example," ACM Computing Surveys (CSUR), vol. 54, no. 9, pp. 1–37, 2021.
- [333] Y. Tian, D. Lo, and C. Sun, "Drone: Predicting priority of reported bugs by multi-factor analysis," in 2013 IEEE International Conference on Software Maintenance. IEEE, 2013, pp. 200–209.
- [334] M. Flint, M. Polycarpou, and E. Fernandez-Gaucherand, "Cooperative control for multiple autonomous UAV's searching for targets," in *Proceedings of the 41st IEEE Conference on Decision and Control*, 2002., vol. 3. IEEE, 2002, pp. 2823–2828.
- [335] Y. Zhang, Mobile Edge Computing for Beyond 5G/6G. Cham: Springer International Publishing, 2022, pp. 37–45.
- [336] H. V. Abeywickrama, B. A. Jayawickrama, Y. He, and E. Dutkiewicz, "Empirical power consumption model for UAVs," in 2018 IEEE 88th Vehicular Technology Conference (VTC-Fall). IEEE, 2018, pp. 1–5.
- [337] H. Huang, A. V. Savkin, and C. Huang, "Reliable path planning for drone delivery using a stochastic time-dependent public transportation network," *IEEE Transactions on Intelligent Trans*portation Systems, vol. 22, no. 8, pp. 4941–4950, 2021.
- [338] J. Rao and S. Biswas, "Network-assisted sink navigation for distributed data gathering: Stability and delay-energy trade-offs," Computer Communications, vol. 33, no. 2, pp. 160–175, 2010.
- [339] A. Shamsoshoara, M. Khaledi, F. Afghah, A. Razi, and J. Ashdown, "Distributed cooperative spectrum sharing in UAV networks using multi-agent reinforcement learning," in 2019 16th IEEE Annual Consumer Communications & Networking Conference (CCNC). IEEE, 2019, pp. 1–6.
- [340] V. Spurný, T. Báča, M. Saska, R. Pěnička, T. Krajník, J. Thomas, D. Thakur, G. Loianno, and V. Kumar, "Cooperative autonomous search, grasping, and delivering in a treasure hunt scenario by a team of unmanned aerial vehicles," *Journal of Field Robotics*, vol. 36, no. 1, pp. 125–148, 2019.

- [341] X. Yuan, Z. Feng, W. Xu, W. Ni, J. A. Zhang, Z. Wei, and R. P. Liu, "Capacity analysis of UAV communications: Cases of random trajectories," *IEEE Transactions on Vehicular Technology*, vol. 67, no. 8, pp. 7564–7576, 2018.
- [342] B. Li, S. Liang, Z. Gan, D. Chen, and P. Gao, "Research on multi-UAV task decision-making based on improved MADDPG algorithm and transfer learning," *International Journal of Bio-Inspired Computation*, vol. 18, no. 2, pp. 82–91, 2021.
- Computation, vol. 18, no. 2, pp. 82–91, 2021.
 [343] B. Song, X. Wang, W. Ni, Y. Song, R. P. Liu, G.-P. Jiang, and Y. J. Guo, "Reliability analysis of large-scale adaptive weighted networks," *IEEE Transactions on Information Forensics and Security*, vol. 15, pp. 651–665, 2020.
- [344] L. Xiao, C. Xie, M. Min, and W. Zhuang, "User-centric view of unmanned aerial vehicle transmission against smart attacks," IEEE Transactions on Vehicular Technology, vol. 67, no. 4, pp. 3420– 3430, 2017
- [345] X. Yuan, W. Ni, M. Ding, K. Wei, J. Li, and H. Vincent Poor, "Amplitude-varying perturbation for balancing privacy and utility in federated learning," *IEEE Transactions on Information Foren*sics and Security, pp. 1–14, Early Access, Mar. 2023.
- [346] H. S. Munawar, F. Ullah, S. Qayyum, S. I. Khan, and M. Mojta-hedi, "UAVs in disaster management: Application of integrated aerial imagery and convolutional neural network for flood detection," Sustainability, vol. 13, no. 14, p. 7547, 2021.
- [347] P. Radoglou-Grammatikis, P. Sarigiannidis, T. Lagkas, and I. Moscholios, "A compilation of UAV applications for precision agriculture," Computer Networks, vol. 172, p. 107148, 2020.
- [348] M. Terzi, A. Ánastasiou, P. Kolios, C. Panayiotou, and T. Theocharides, "Swifters: A multi-UAV platform for disaster management," in 2019 International Conference on Information and Communication Technologies for Disaster Management (ICT-DM). IEEE, 2019, pp. 1–7.
- [349] M. Calzavara, D. Battini, D. Bogataj, F. Sgarbossa, and I. Zennaro, "Ageing workforce management in manufacturing systems: state of the art and future research agenda," *International Journal of Production Research*, vol. 58, no. 3, pp. 729–747, 2020.
- [350] C. Huang, H. Huang, J. Zhang, P. Hang, Z. Hu, and C. Lv, "Human-machine cooperative trajectory planning and tracking for safe automated driving," *IEEE Transactions on Intelligent Trans*portation Systems, 2021.
- [351] N. A. Khan, N. Jhanjhi, S. N. Brohi, R. S. A. Usmani, and A. Nayyar, "Smart traffic monitoring system using unmanned aerial vehicles (UAVs)," Computer Communications, vol. 157, pp. 434–443, 2020.
- [352] K. Li, W. Ni, and F. Dressler, "LSTM-characterized deep reinforcement learning for continuous flight control and resource allocation in UAV-assisted sensor network," IEEE Internet of Things Journal, p. early access, 2021.
- [353] H. Chao, Y. Cao, and Y. Chen, "Autopilots for small unmanned aerial vehicles: a survey," *International Journal of Control, Automa*tion and Systems, vol. 8, no. 1, pp. 36–44, 2010.
- [354] A. Singla, S. Padakandla, and S. Bhatnagar, "Memory-based deep reinforcement learning for obstacle avoidance in UAV with limited environment knowledge," *IEEE Transactions on Intelligent Transportation Systems*, vol. 22, no. 1, pp. 107–118, 2021.
- [355] Y. Lin, M. Wang, X. Zhou, G. Ding, and S. Mao, "Dynamic spectrum interaction of UAV flight formation communication with priority: A deep reinforcement learning approach," *IEEE Transactions on Cognitive Communications and Networking*, vol. 6, no. 3, pp. 892–903, 2020.
- [356] W. Koch, R. Mancuso, R. West, and A. Bestavros, "Reinforcement learning for UAV attitude control," ACM Transactions on Cyber-Physical Systems, vol. 3, no. 2, pp. 1–21, 2019.
- [357] B. Li, Z. Gan, D. Chen, and D. Sergey Aleksandrovich, "UAV maneuvering target tracking in uncertain environments based on deep reinforcement learning and meta-learning," *Remote Sensing*, vol. 12, no. 22, p. 3789, 2020.
- [358] R. Chew, J. Rineer, R. Beach, M. O'Neil, N. Ujeneza, D. Lapidus, T. Miano, M. Hegarty-Craver, J. Polly, and D. S. Temple, "Deep neural networks and transfer learning for food crop identification in UAV images," *Drones*, vol. 4, no. 1, p. 7, 2020.
- [359] H. Wu, H. Li, A. Shamsoshoara, A. Razi, and F. Afghah, "Transfer learning for wildfire identification in UAV imagery," in 2020 54th Annual Conference on Information Sciences and Systems (CISS). IEEE, 2020, pp. 1–6.



Harrison Kurunathan is an integrated researcher with CISTER, Porto, Portugal. He received his PhD (2021) in Electrical and Computer Engineering from the University of Porto, Portugal. He holds a bachelor's degree (2012) in the field of electronics and communication from SRM University, India and a master's degree in Very Large-Scale Integration (2014) from SSN College of Engineering, Anna University, India. He was an assistant professor at the Department of Electronics and Communication Engineering

at SRM University, India. His research areas include machine learning, wireless sensor networks, VLC, network protocols, network security, IoT and cooperative CPS.



Hailong Huang received the B.Sc. degree in automation, from China University of Petroleum, Beijing, China, in 2012, and the Ph.D degree in Systems and Control from the University of New South Wales, Sydney, Australia, in 2018. He was a post-doctoral research fellow at the School of Electrical Engineering and Telecommunications, University of New South Wales, Sydney, Australia. He is now an Assistant Professor at the Department of Aeronautical and Aviation Engineering, the Hong Kong Polytechnic University,

Hong Kong. His current research interests include guidance, navigation, and control of UAVs and mobile robots. He is an Associate Editor of IEEE Transactions on Vehicular Technology, IEEE Transactions on Intelligent Vehicles, Intelligent Service Robotics, and International Journal of Advanced Robotic Systems, and an editorial board member of the International Journal of Dynamics and Control.



kai Li Kai Li (S'09-M'14-SM'20) received the B.E. degree from Shandong University, Weihai, China, in 2009, the M.S. degree from The Hong Kong University of Science and Technology, Hong Kong, in 2010, and the Ph.D. degree in computer science from The University of New South Wales, Sydney, NSW, Australia, in 2014. He currently serves as a Visiting Research Scientist with the Division of Electrical Engineering, Department of Engineering, University of Cambridge, Cambridge, U.K. He is also a Senior Re-

search Scientist with CISTER Research Centre, Porto, Portugal. He is a CMU-Portugal Research Fellow, jointly supported by Carnegie Mellon University (CMU), Pittsburgh, PA, USA, and The Foundation for Science and Technology, Lisbon, Portugal. In 2022, he served as a Visiting Research Scholar with the CyLab Security and Privacy Institute, CMU. Prior to this engagement, he was a Postdoctoral Research Fellow with the SUTD-MIT International Design Centre, The Singapore University of Technology and Design, Singapore, from 2014 to 2016. He has also held positions as a Visiting Research Assistant with the ICT Centre, CSIRO, Brisbane, QLD, Australia, from 2012 to 2013, and a Research Assistant with the Mobile Technologies Centre, The Chinese University of Hong Kong, Hong Kong, from 2010 to 2011. Dr. Li has served as an Associate Editor for Computer Communications (Elsevier), Ad Hoc Networks (Elsevier) since 2021, as well as the IEEE ACCESS since 2018.



Wei Ni (M'09-SM'15) received the B.E. and Ph.D. degrees in Communication Science and Engineering from Fudan University, Shanghai, China, in 2000 and 2005, respectively. He is a Principal Research Scientist at CSIRO, Sydney, Australia, a Conjoint Professor at the University of New South Wales, an Adjunct Professor at the University of Technology Sydney, and an Honorary Professor at Macquarie University. He was a Postdoctoral Fellow at Shanghai Jiaotong University from 2005 to 2008; Deputy Project

Manager at Bell Labs, Alcatel/Álcatel-Lucent from 2005 to 2008; and Senior Researcher at Nokia from 2008 to 2009. He has authored eight book chapters, more than 300 journal papers, more than 100 conference papers, 26 patents, and ten standard proposals accepted by IEEE. His research interests include machine learning, online learning, stochastic optimization, and their applications to the security, integrity and efficiency of network systems.

Dr. Ni is an Editor for IEEE Transactions on Vehicular Technology since 2022, IEEE Transactions on Wireless Communications since 2018, and Cambridge Press New Research Directions: Cyber-Physical Systems since 2022. He served as the Chair of the IEEE Vehicular Technology Society New South Wales Chapter from 2020 to 2022, the Secretary and then the Vice-Chair of the Chapter from 2015 to 2019, Track Chair for VTC-Spring 2017, Track Co-chair for IEEE VTC-Spring 2016, Publication Chair for BodyNet 2015, and Student Travel Grant Chair for WPMC 2014.



Ekram Hossain (F'15) is a Professor and the Associate Head (Graduate Studies) in the Department of Electrical and Computer Engineering at University of Manitoba, Canada. He is a Member (Class of 2016) of the College of the Royal Society of Canada. Also, he is a Fellow of the Canadian Academy of Engineering and a Fellow of the Engineering Institute of Canada. Dr. Hossain's current research interests include design, analysis, and optimization beyond 5G/6G cellular wireless networks. He was

elevated to an IEEE Fellow "for contributions to spectrum management and resource allocation in cognitive and cellular radio networks". He received the 2017 IEEE ComSoc TCGCC (Technical Committee on Green Communications & Computing) Distinguished Technical Achievement Recognition Award "for outstanding technical leadership and achievement in green wireless communications and networking". Dr. Hossain has won several research awards including the "2017 IEEE Communications Society Best Survey Paper Award and the 2011 IEEE Communications Society Fred Ellersick Prize Paper Award. He was listed as a Clarivate Analytics Highly Cited Researcher in Computer Science in 2017, 2018, 2019, 2020, 2021, and 2022. Currently he serves as an Editor for the IEEE Transactions on Mobile Computing and the IEEE ComSoc Director of Online Content. Previously,he served as the Editorin-Chief (EiC) of the IEEE Press (2018-2021) and the EiC of the IEEE Communications Surveys and Tutorials (2012-2016). He was a Distinguished Lecturer of the IEEE Communications Society and the IEEE Vehicular Technology Society. He served as the Director of Magazines for the IEEE Communications Society (2020-2021). Also, he was an elected member of the Board of Governors of the IEEE Communications Society for the term 2018-2020.